Worksheet for Drilling/Operating Permits

Corpora Farms – Wells 14-17

BVDO-0390 | BVDO-0391 | BVDO-0392 | BVDO-0393

Corpora Farms seeks Drilling/Operating permits for the purpose of:

- Agricultural
- Industrial
- Commercial
- Public Water Supply
- Municipal Use

Proposed Well 14 (BVDO-0390):

Located at: N 30.744050° W 96.543139° 1.46 miles ENE of the intersection of Mumford Benchley Road and FM 50 in Robertson County.

Proposed Well 15 (BVDO-0391):

Located at: N 30.750161° W 96.531417° 2.28 miles ENE of the intersection of Mumford Benchley Road and FM 50 in Robertson County.

Proposed Well 16 (BVDO-0392):

Located at: N 30.746025° W 96.539278° 1.73 miles ENE of the intersection of Mumford Benchley Road and FM 50 in Robertson County.

Proposed Well 17 (BVDO-0393):

Located at: N 30.748333° W 96.534861° 2.04 miles ENE of the intersection of Mumford Benchley Road and FM 50 in Robertson County.

Beneficial Uses: Agricultural, Industrial, Commercial, Public Water Supply, Municipal

Aquifer of Origin: **Simsboro** (all wells)

Acreage: Approximately 52.2 acres

Well Column: To Be Determined (all wells)

Rate of Production:	Well 14	375 gpm
	Well 15	375 gpm
	Well 16	375 gpm
	Well 17	375 gpm

Max. Annual Production: Well 14 485 ac-ft/yr

Well 15 485 ac-ft/yr Well 16 485 ac-ft/yr Well 17 485 ac-ft/yr

This application meets all of the specifications listed in BVGCD Rule 7.1 (c) regarding production-based acreage. Below is the formula used to calculate and verify the applicant's compliance and was applied to each of the wells listed below:

Formula

acre feet/year x .62 = gpm on an average annual basis

Average Annual gpm x 1' for Simsboro wells = radius from the wellhead radius x radius x = 3.14 =square feet around the well

Square feet around well/43,560 = contiguous acres to be assigned to the well.

Well	Acre feet/year	Contiguous Acres Assigned
Well 1	485	6.52
Well 2	485	6.52
Well 3	485	6.52
Well 4	485	6.52

The footprint of each of the wells lies entirely within the property controlled by the applicant.

This application is administratively complete.

It is the recommendation of the General Manager to approve the four (4) permits as presented.

Corpora Farms - Mumford | Well 14 | BVDO-0390 | Simsboro | 485 ac-ft/yr | 300.70' radius




July 22, 2023

Override 1

BVGCDWells

Override 1

RobertsonCADParcels



Operating Permit Issued By Direction of the Board of Directors of the Brazos Valley Groundwater Conservation District



This Operating Permit is granted to Corpora Farm (Permittee) authorizing the Permittee to operate a water well, known as Well 14 ("Well"), at the location specified below, within the Brazos Valley Groundwater Conservation District (District), for the beneficial purpose of producing water for Agricultural, Industrial, Commercial, Municipal, and Public Water Supply uses. Permittee is authorized to operate the Well located at N 30.744050° and W 96.543139° to produce water from the Simsboro Aquifer at an annual maximum capacity not to exceed 375 GPM and a maximum annual production of 485 acre feet/year.

Operating Permit Term:

- (a) An operating and drilling permit for a well or well site will automatically expire within three years from its issuance if the permitted well(s) has not been completed or is not significantly under development.
- (b) Unless specified otherwise by the Board or these Rules, operating permits are effective for five-year terms. At the end of each five-year term, the permit shall be renewed by the Board for an additional five-year term, upon submittal of a permit renewal application by the permit holder that provides adequate evidence of continued beneficial use for the permitted amount of water withdrawal. The District shall send notices to permit holders that contain the permit renewal applications, prior to permit expirations.
- (c) The District may amend or revoke an operating permit at any time if there is evidence of:
 - (1) the owner or operator of the well or well system has operated in violation of their permit, District Rules, or Chapter 36 of the Texas Water Code; or
 - (2) a change in the permit is required to prevent waste and achieve water conservation, minimize as far as practicable the drawdown of the water table or reduction of artesian pressure, lessen interference between wells, or control and prevent subsidence; or
 - (3) The permitted well(s) has not been completed, is not significantly under construction; or no significant progress is being made toward construction.

This permit is issued and effective as of September 14, 2023.

Special Provisions/Notes:

This is a multi-use permit for Agricultural, Industrial, Commercial, Municipal, and Public Water Supply uses. Purpose of use will be metered and reported separately. Purpose of use will be metered and reported separately.

Corpora Farms - Mumford | Well 15 | BVDO-0391 | Simsboro | 485 ac-ft/yr | 300.70' radius




July 22, 2023

Override 1

BVGCDWells

Override 1 RobertsonCADParcels



Operating Permit Issued By Direction of the Board of Directors of the Brazos Valley Groundwater Conservation District



This Operating Permit is granted to Corpora Farm (Permittee) authorizing the Permittee to operate a water well, known as Well 16 ("Well"), at the location specified below, within the Brazos Valley Groundwater Conservation District (District), for the beneficial purpose of producing water for Agricultural, Industrial, Commercial, Municipal, and Public Water Supply uses. Permittee is authorized to operate the Well located at N 30.746025° and W 96.539278° to produce water from the Simsboro Aquifer at an annual maximum capacity not to exceed 375 GPM and a maximum annual production of 485 acre feet/year.

Operating Permit Term:


- (a) An operating and drilling permit for a well or well site will automatically expire within three years from its issuance if the permitted well(s) has not been completed or is not significantly under development.
- (b) Unless specified otherwise by the Board or these Rules, operating permits are effective for five-year terms. At the end of each five-year term, the permit shall be renewed by the Board for an additional five-year term, upon submittal of a permit renewal application by the permit holder that provides adequate evidence of continued beneficial use for the permitted amount of water withdrawal. The District shall send notices to permit holders that contain the permit renewal applications, prior to permit expirations.
- (c) The District may amend or revoke an operating permit at any time if there is evidence of:
 - (1) the owner or operator of the well or well system has operated in violation of their permit, District Rules, or Chapter 36 of the Texas Water Code; or
 - (2) a change in the permit is required to prevent waste and achieve water conservation, minimize as far as practicable the drawdown of the water table or reduction of artesian pressure, lessen interference between wells, or control and prevent subsidence; or
 - (3) The permitted well(s) has not been completed, is not significantly under construction; or no significant progress is being made toward construction.

This permit is issued and effective as of September 14, 2023.

Special Provisions/Notes:

This is a multi-use permit for Agricultural, Industrial, Commercial, Municipal, and Public Water Supply uses. Purpose of use will be metered and reported separately. Purpose of use will be metered and reported separately.

Corpora Farms - Mumford | Well 16 | BVDO-0392 | Simsboro | 485 ac-ft/yr | 300.70' radius




July 22, 2023

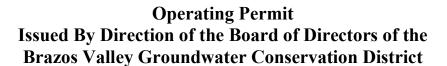
Override 1

BVGCDWells

Override 1

RobertsonCADParcels







This Operating Permit is granted to Corpora Farm (Permittee) authorizing the Permittee to operate a water well, known as Well 16 ("Well"), at the location specified below, within the Brazos Valley Groundwater Conservation District (District), for the beneficial purpose of producing water for Agricultural, Industrial, Commercial, Municipal, and Public Water Supply uses. Permittee is authorized to operate the Well located at N 30.746025° and W 96.539278° to produce water from the Simsboro Aquifer at an annual maximum capacity not to exceed 375 GPM and a maximum annual production of 485 acre feet/year.


Operating Permit Term:

- (a) An operating and drilling permit for a well or well site will automatically expire within three years from its issuance if the permitted well(s) has not been completed or is not significantly under development.
- (b) Unless specified otherwise by the Board or these Rules, operating permits are effective for five-year terms. At the end of each five-year term, the permit shall be renewed by the Board for an additional five-year term, upon submittal of a permit renewal application by the permit holder that provides adequate evidence of continued beneficial use for the permitted amount of water withdrawal. The District shall send notices to permit holders that contain the permit renewal applications, prior to permit expirations.
- (c) The District may amend or revoke an operating permit at any time if there is evidence of:
 - (1) the owner or operator of the well or well system has operated in violation of their permit, District Rules, or Chapter 36 of the Texas Water Code; or
 - (2) a change in the permit is required to prevent waste and achieve water conservation, minimize as far as practicable the drawdown of the water table or reduction of artesian pressure, lessen interference between wells, or control and prevent subsidence; or
 - (3) The permitted well(s) has not been completed, is not significantly under construction; or no significant progress is being made toward construction.

This permit is issued and effective as of September 14, 2023.

Special Provisions/Notes: None

Corpora Farms - Mumford | Well 17 | BVDO-0393 | Simsboro | 485 ac-ft/yr | 300.70' radius




July 22, 2023

Override 1

BVGCDWells

Override 1 RobertsonCADParcels



Operating Permit Issued By Direction of the Board of Directors of the Brazos Valley Groundwater Conservation District



This Operating Permit is granted to Corpora Farm (Permittee) authorizing the Permittee to operate a water well, known as Well 17 ("Well"), at the location specified below, within the Brazos Valley Groundwater Conservation District (District), for the beneficial purpose of producing water for Agricultural, Industrial, Commercial, Municipal, and Public Water Supply uses. Permittee is authorized to operate the Well located at N 30.748333° and W 96.534861° to produce water from the Simsboro Aquifer at an annual maximum capacity not to exceed 375 GPM and a maximum annual production of 485 acre feet/year.

Operating Permit Term:

- (a) An operating and drilling permit for a well or well site will automatically expire within three years from its issuance if the permitted well(s) has not been completed or is not significantly under development.
- (b) Unless specified otherwise by the Board or these Rules, operating permits are effective for five-year terms. At the end of each five-year term, the permit shall be renewed by the Board for an additional five-year term, upon submittal of a permit renewal application by the permit holder that provides adequate evidence of continued beneficial use for the permitted amount of water withdrawal. The District shall send notices to permit holders that contain the permit renewal applications, prior to permit expirations.
- (c) The District may amend or revoke an operating permit at any time if there is evidence of:
 - (1) the owner or operator of the well or well system has operated in violation of their permit, District Rules, or Chapter 36 of the Texas Water Code; or
 - (2) a change in the permit is required to prevent waste and achieve water conservation, minimize as far as practicable the drawdown of the water table or reduction of artesian pressure, lessen interference between wells, or control and prevent subsidence; or
 - (3) The permitted well(s) has not been completed, is not significantly under construction; or no significant progress is being made toward construction.

This permit is issued and effective as of September 14, 2023.

Special Provisions/Notes:

This is a multi-use permit for Agricultural, Industrial, Commercial, Municipal, and Public Water Supply uses. Purpose of use will be metered and reported separately. Purpose of use will be metered and reported separately.