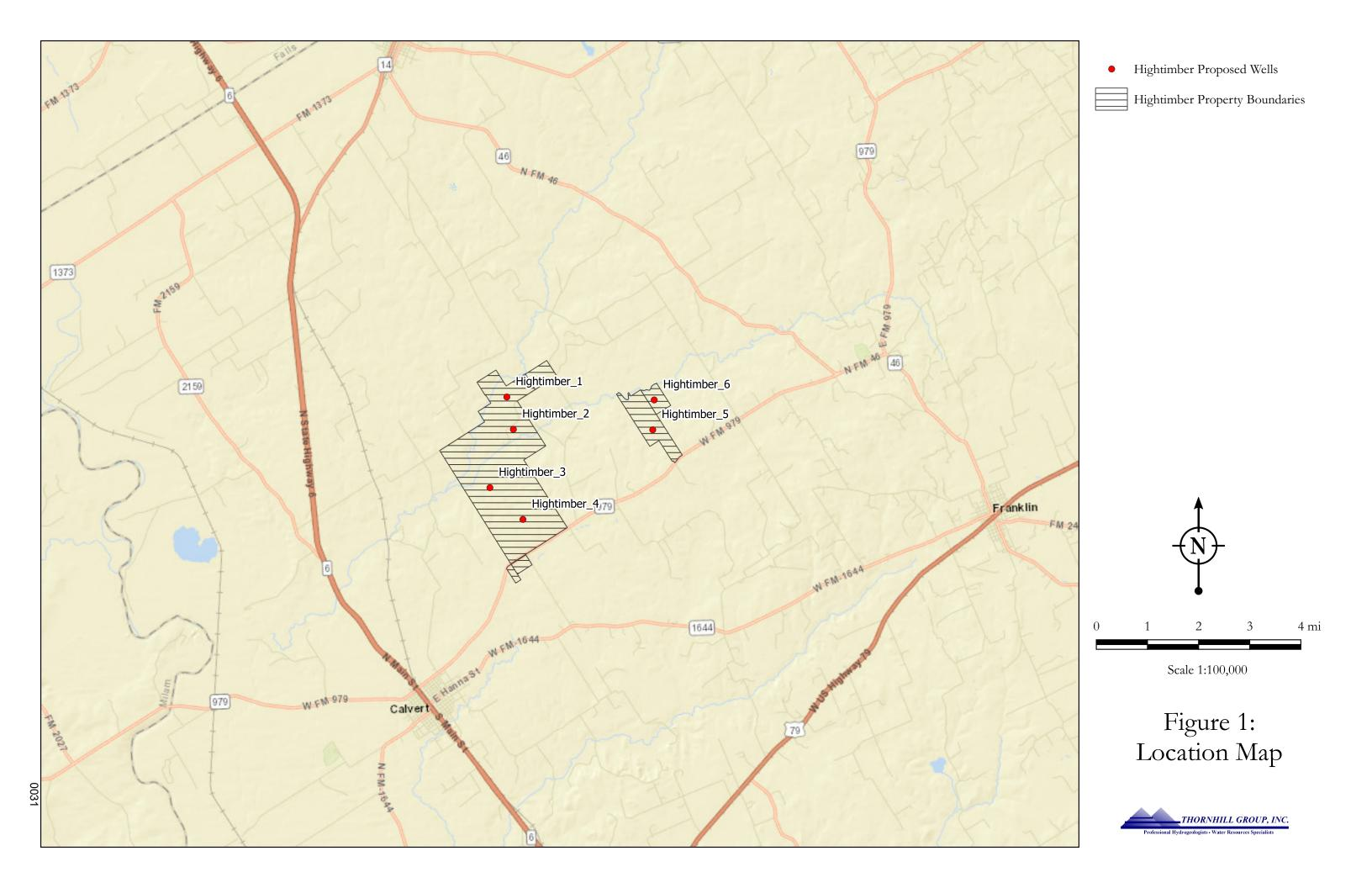
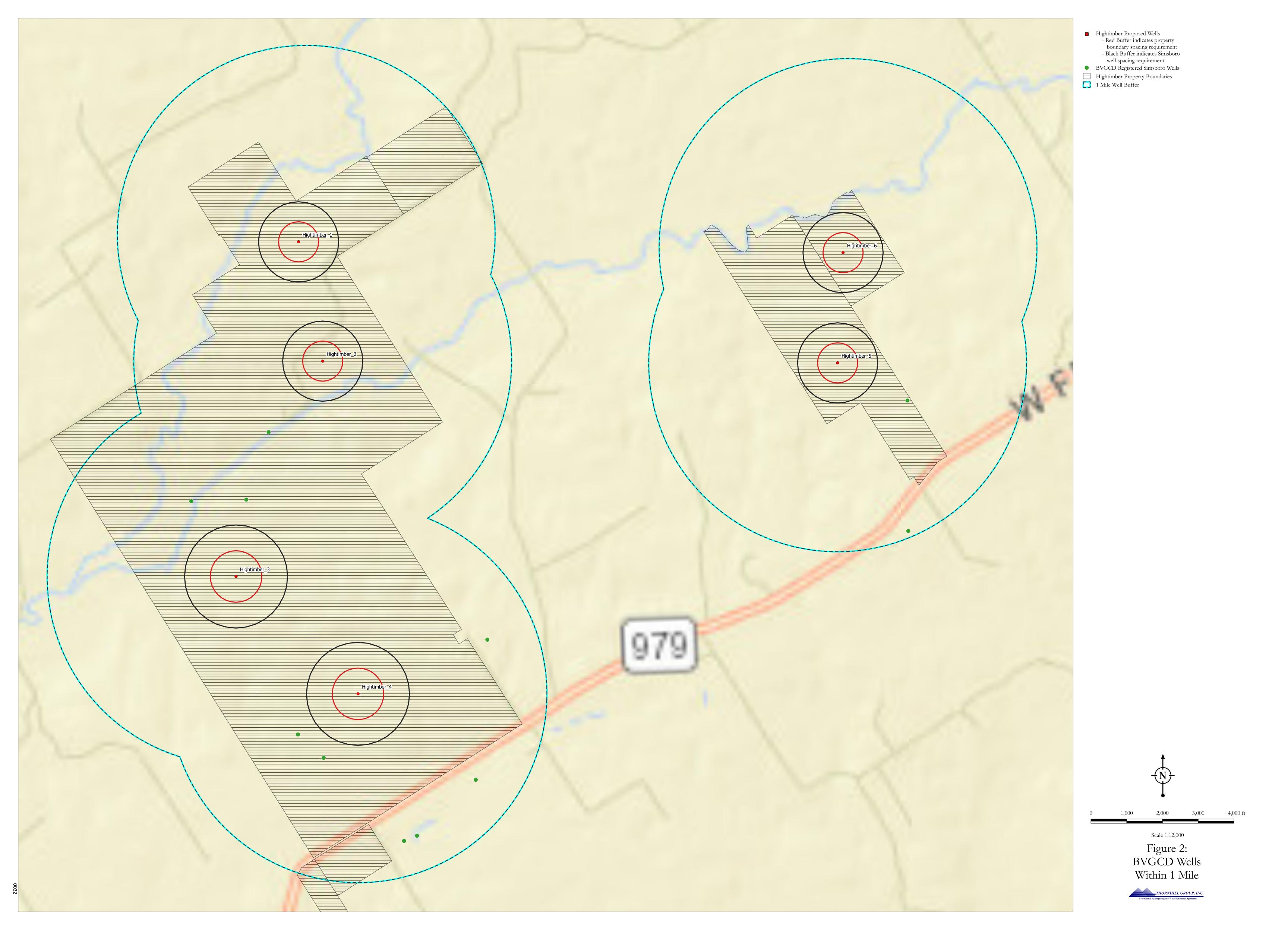
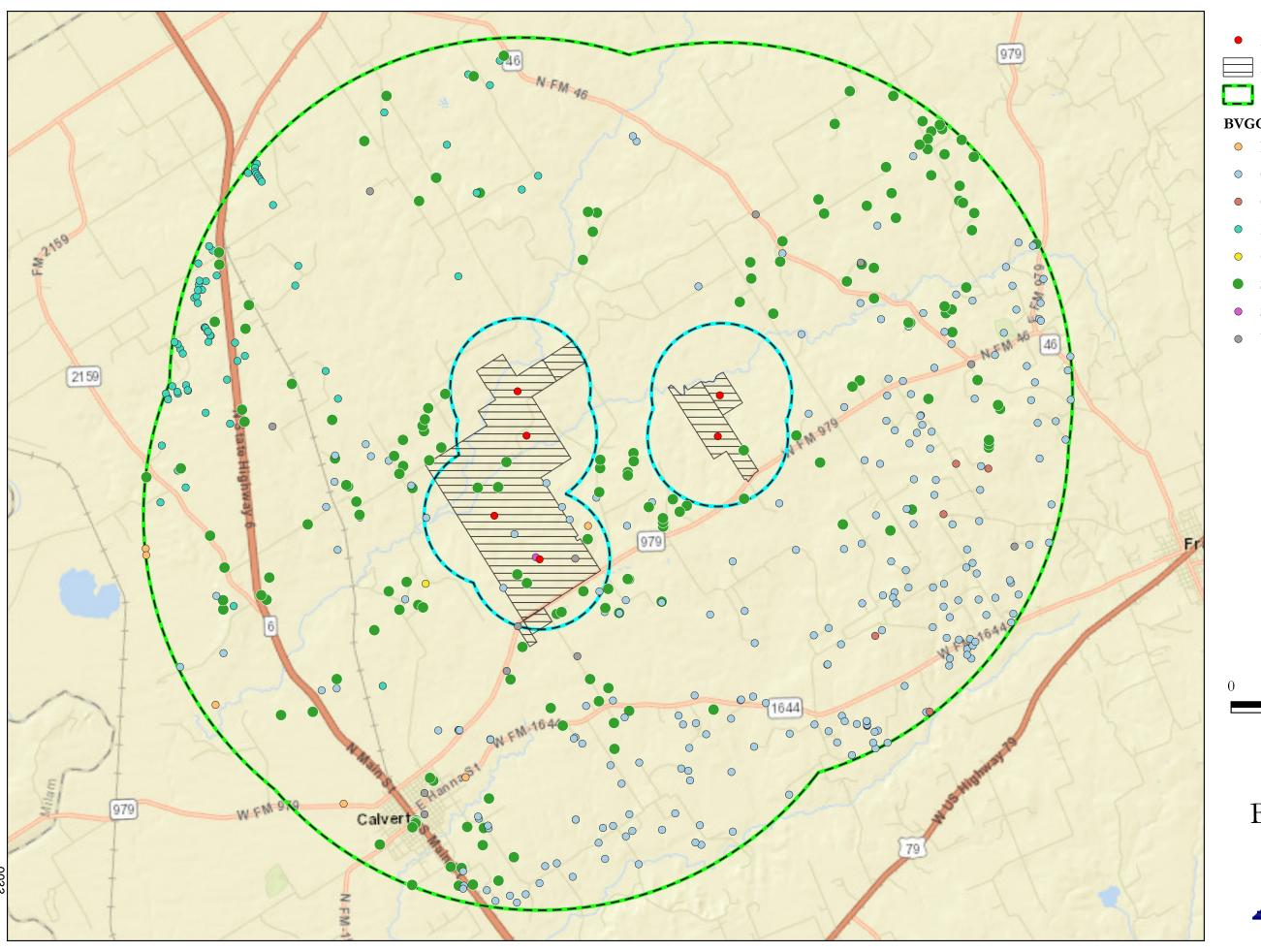
ATTACHMENT 1 – FIGURES







- Hightimber Proposed Wells
- Hightimber Property Boundaries
- 5 Mile Well Buffer

BVGCD Wells Within 5 Miles

- Brazos River Alluvium
- Calvert Bluff
- Carrizo
- Hooper
- Queen City
- Simsboro
- Sparta
- Unknown

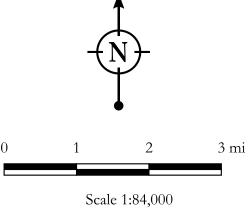
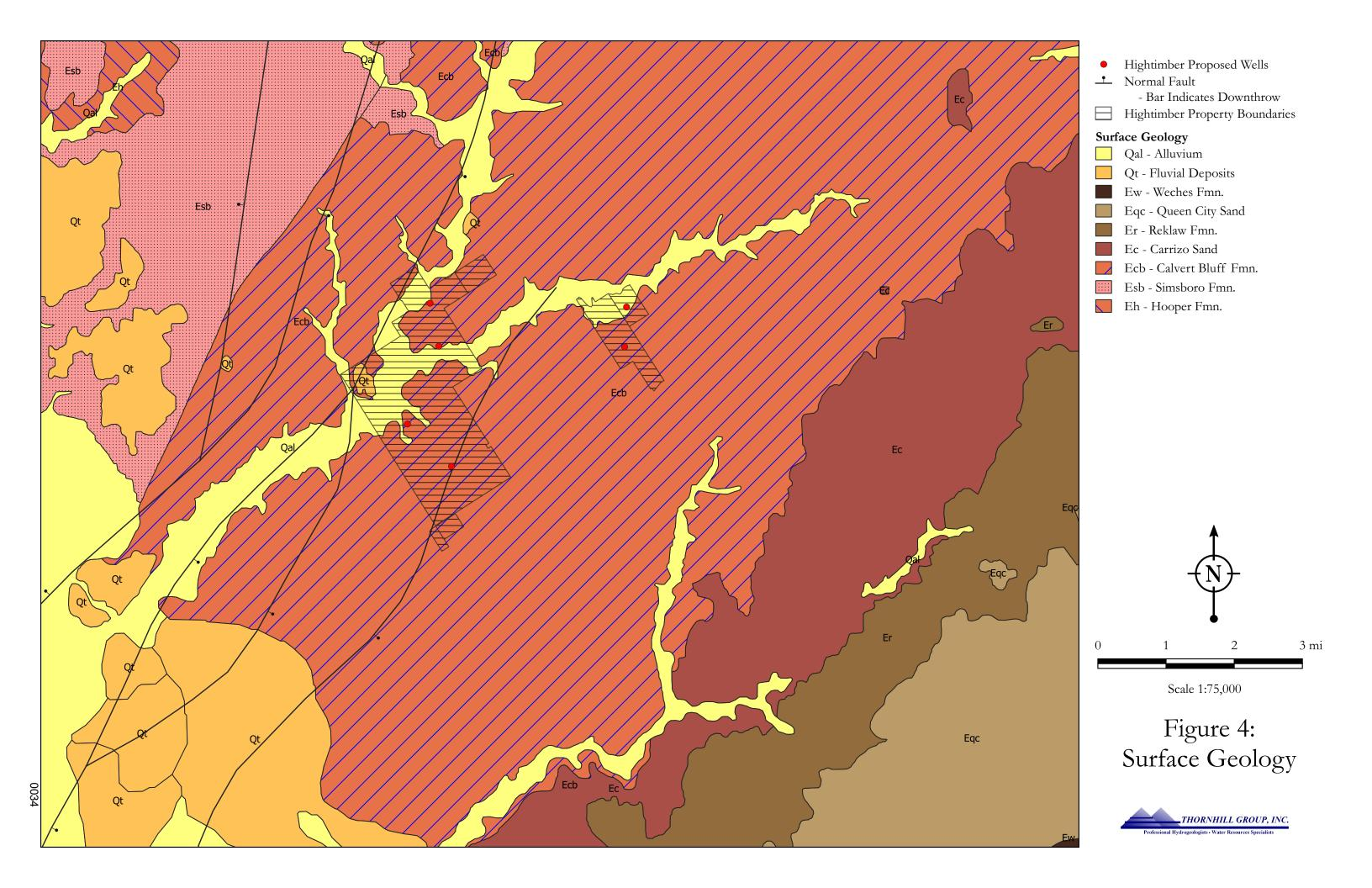
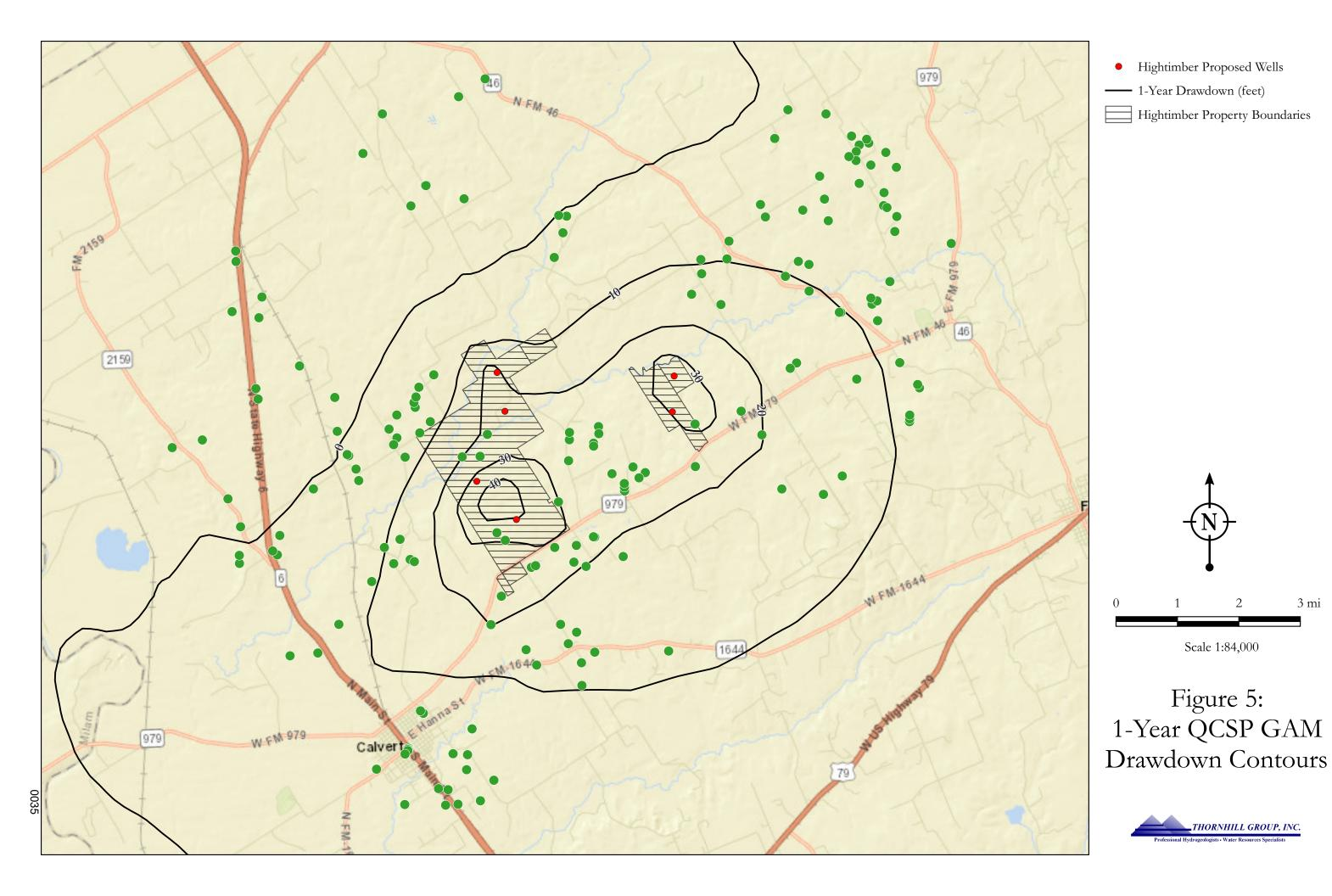
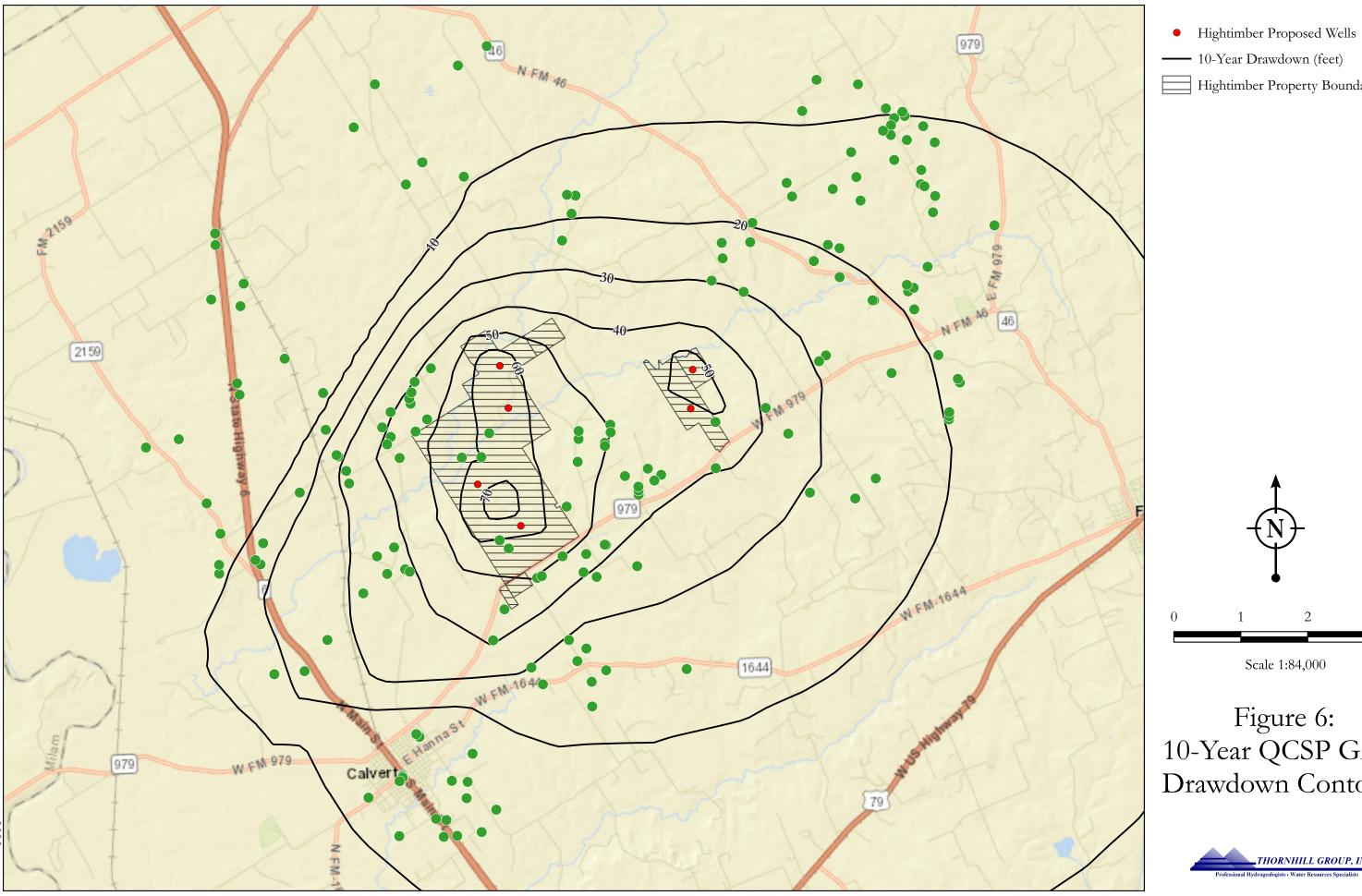


Figure 3:
BVGCD Wells in
5-mile Radius

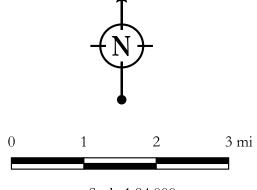






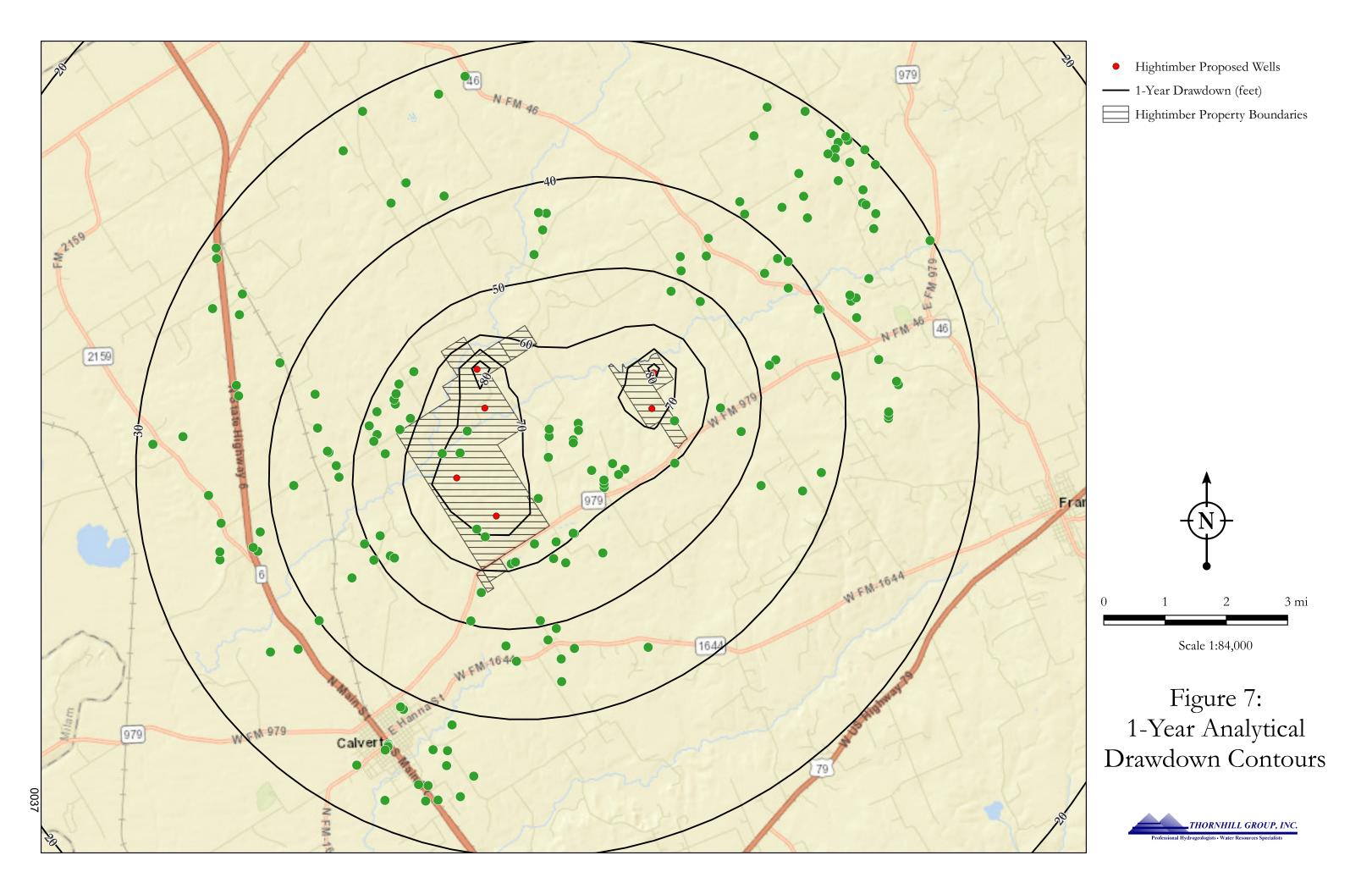


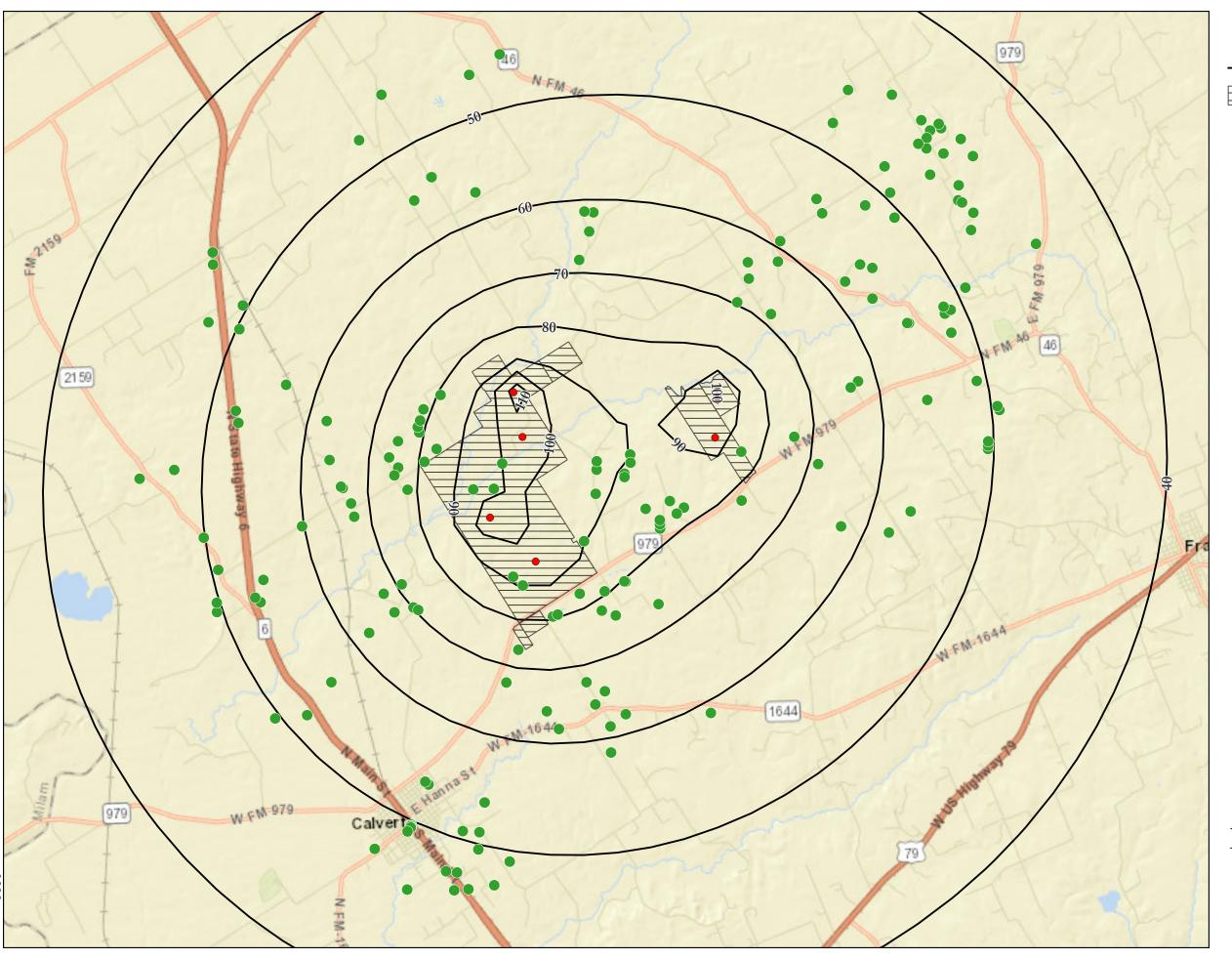
Hightimber Property Boundaries



10-Year QCSP GAM Drawdown Contours







- Hightimber Proposed Wells10-Year Drawdown (feet)
- Hightimber Property Boundaries

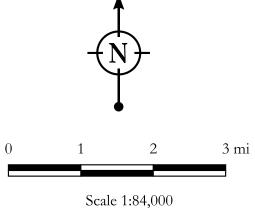


Figure 8: 10-Year Analytical Drawdown Contours

