	Α	В	С	D	E	F
1	Wells permitted pursuant to District Rule 8.3(j) - October 2021					
2						
3	Permit #	<u>Permittee</u>	<u>Aquifer</u>	Permitted Amt.	Type of Use	<u>Date</u>
4						
5	BVDO-0288	Michael Jimmy Farm, LLC (Eric Tran)	Simsboro	20.00	Agricultural	10/28/2021
6	BVDO-0289	Michael Jimmy Farm, LLC (Eric Tran)	Simsboro	20.00	Agricultural	10/28/2021
7						
8				40.00		
9	Well(s) - 2					
10	1					
11						
12						
13 14						
15						
16						
17	GM Permitted Wells (2021) - 5					
18						
19						
20	BRAA - 70 ac-ft					
21	Carrizo - 25 ac-ft					
22	Sparta - 957.3 ac-ft					
23	Queen City - 399 ac-ft					
24	Simsboro - 4,153 ac-ft					

Worksheet for a Drilling/Operating Permit Michael Jimmy Farm, LLC (BVDO-0288)

Eric Tran (Michael Jimmy Farm, LLC) seeks one (1) Drilling/Operating permit for the purpose of:

Agricultural Use – Water supply for poultry farm operations

New Well:

Well #1 (BVDO-0288) Located at: N 31.053223° W 96.622674° 1.72 miles N of the intersection of Rose Hill Road and FM 979 in Robertson County

Tract Size: Approximately 50.24 acres

Beneficial Use: Agricultural - Water supply for poultry farm operations

Aquifer of Origin: Simsboro

Well Column: 4.5"

Rate of Production: **50 gpm**

Max. Annual Production: 20 acre feet/year

This application meets all the specifications listed in BVGCD Rule 7.1 (c) regarding production-based acreage. Below are the calculations verifying the applicant's compliance:

20 acre feet/year x .62 = 12.4 gpm on an average annual basis

12.4 x 1'/gpm for Simsboro wells –12.4' radius from the wellhead

12.4' x 12.4' x 3.14 = 482.81 square feet around the well

482.81/43,560 = 0.0111 contiguous acres to be assigned the well

Application is administratively complete.

It is the recommendation by the General Manager to approve the Drilling/Operating permit as presented.

Worksheet for a Drilling/Operating Permit Michael Jimmy Farm, LLC (BVDO-0289)

Eric Tran (Michael Jimmy Farm, LLC) seeks one (1) Drilling/Operating permit for the purpose of:

Agricultural Use – Water supply for poultry farm operations

New Well:

Well #2 (BVDO-0289) Located at: N 31.054119° W 96.622433° 1.78 miles N of the intersection of Rose Hill Road and FM 979 in Robertson County

Tract Size: Approximately 50.24 acres

Beneficial Use: Agricultural - Water supply for poultry farm operations

Aquifer of Origin: Simsboro

Well Column: 4.5"

Rate of Production: **50 gpm**

Max. Annual Production: 20 acre feet/year

This application meets all the specifications listed in BVGCD Rule 7.1 (c) regarding production-based acreage. Below are the calculations verifying the applicant's compliance:

20 acre feet/year x .62 = 12.4 gpm on an average annual basis

12.4 x 1'/gpm for Simsboro wells –12.4' radius from the wellhead

12.4' x 12.4' x 3.14 = 482.81 square feet around the well

482.81/43,560 = 0.0111 contiguous acres to be assigned the well


Application is administratively complete.

It is the recommendation by the General Manager to approve the Drilling/Operating permit as presented.

Michael Jimmy Farm | BVDO-0288, 0289 | Simsboro | 20 ac-ft/yr (each) | 12.4' radius

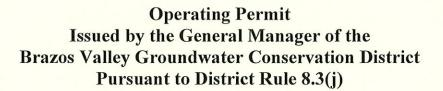






Source: Esri, Maxar, GeoEye, Earthstar Geographics, CNES/Airbus DS, USDA, USGS, AeroGRID, IGN, and the GIS User Community

Permit No. BVDO-0288





This Operating Permit is granted to Michael Jimmy Farm, LLC (Permittee) authorizing the Permittee to operate a water well known as Well #1 ("Well") at the location specified below within the Brazos Valley Groundwater Conservation District (District) for the beneficial purpose of producing water for Agricultural use. Permittee is authorized to operate the Well located at N 31.053223° and W 96.622674° to produce water from the Brazos River Alluvium Aquifer at an annual maximum capacity not to exceed 50 GPM and a maximum annual production of 20 acre feet/year.

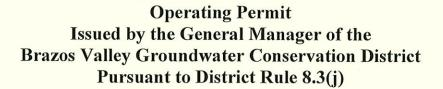
Operating Permit Term:

- (a) The operating permit is effective for a one-year term. At the end of the one-year term, the permit may be renewed by the General Manager for an additional term, upon submittal of a permit renewal application by the permit holder that provides adequate evidence of continued beneficial use for the permitted amount of water withdrawal. The District shall send notices to permit holders that contain the permit renewal applications, prior to permit expirations.
- (b) The District may amend or revoke an operating permit at any time if there is evidence of:
 - (1) the owner or operator of the well or well system has operated in violation of their permit, District Rules, or Chapter 36 of the Texas Water Code; or
 - (2) a change in the permit is required to prevent waste and achieve water conservation, minimize as far as practicable the drawdown of the water table or reduction of artesian pressure, lessen interference between wells, or control and prevent subsidence; or
 - (3) The permitted well(s) has not been completed, is not significantly under construction; or no significant progress is being made toward construction.

This permit is issued and effective as of October 28, 2021.

Special Provisions/Notes: None

Permit No. BVDO-0289





This Operating Permit is granted to Michael Jimmy Farm, LLC (Permittee) authorizing the Permittee to operate a water well known as Well #2 ("Well") at the location specified below within the Brazos Valley Groundwater Conservation District (District) for the beneficial purpose of producing water for Agricultural use. Permittee is authorized to operate the Well located at N 31.054119° and W 96.622433° to produce water from the Brazos River Alluvium Aquifer at an annual maximum capacity not to exceed 50 GPM and a maximum annual production of 20 acre feet/year.

Operating Permit Term:

- (a) The operating permit is effective for a one-year term. At the end of the one-year term, the permit may be renewed by the General Manager for an additional term, upon submittal of a permit renewal application by the permit holder that provides adequate evidence of continued beneficial use for the permitted amount of water withdrawal. The District shall send notices to permit holders that contain the permit renewal applications, prior to permit expirations.
- (b) The District may amend or revoke an operating permit at any time if there is evidence of:
 - (1) the owner or operator of the well or well system has operated in violation of their permit, District Rules, or Chapter 36 of the Texas Water Code; or
 - (2) a change in the permit is required to prevent waste and achieve water conservation, minimize as far as practicable the drawdown of the water table or reduction of artesian pressure, lessen interference between wells, or control and prevent subsidence; or
 - (3) The permitted well(s) has not been completed, is not significantly under construction; or no significant progress is being made toward construction.

This permit is issued and effective as of October 28, 2021.

Special Provisions/Notes: None