*Slides 11 and 19 of the January 11, 2024 presentation have been updated due to a conversion issue with the Digital Elevation Models used to generate the Simulated Depth to Water in the Simsboro Aquifer at 2070 map (Slide 11) and the Simulated Depth to Water in the Carrizo Aquifer at 2070 map (Slide 19).

Brazos Valley Groundwater Conservation District

Model Simulation Results

S-19 Well file plus BVGCD permits issued since previously adopted DFCs

January 11, 2024



Purpose of BV-Run2

- Assessing potential impacts
- GMA 12 Joint Planning Preparation for DFC discussions



Assumption for BV-Run2

• "S-19" well file used as base pumping with GAM V3.02

• No other changes to pumping in GMA 12

- For BVGCD permits approved since S-19
 - Well file updates related to Upwell Brazos Valley Farm LLC, pumping begin in 2025
 - Permits issued in 2023 starting pumping at full amount in 2030



Simsboro Assumptions for BV-Run2

2022 Simsboro Aquifer Permits:

Upwell Brazos Valley Farm, LLC 59,995 ac-ft (Total Upwell) 34,516 ac-ft (New Upwell) 49,999 ac-ft (Upwell Total without Historical Wells)

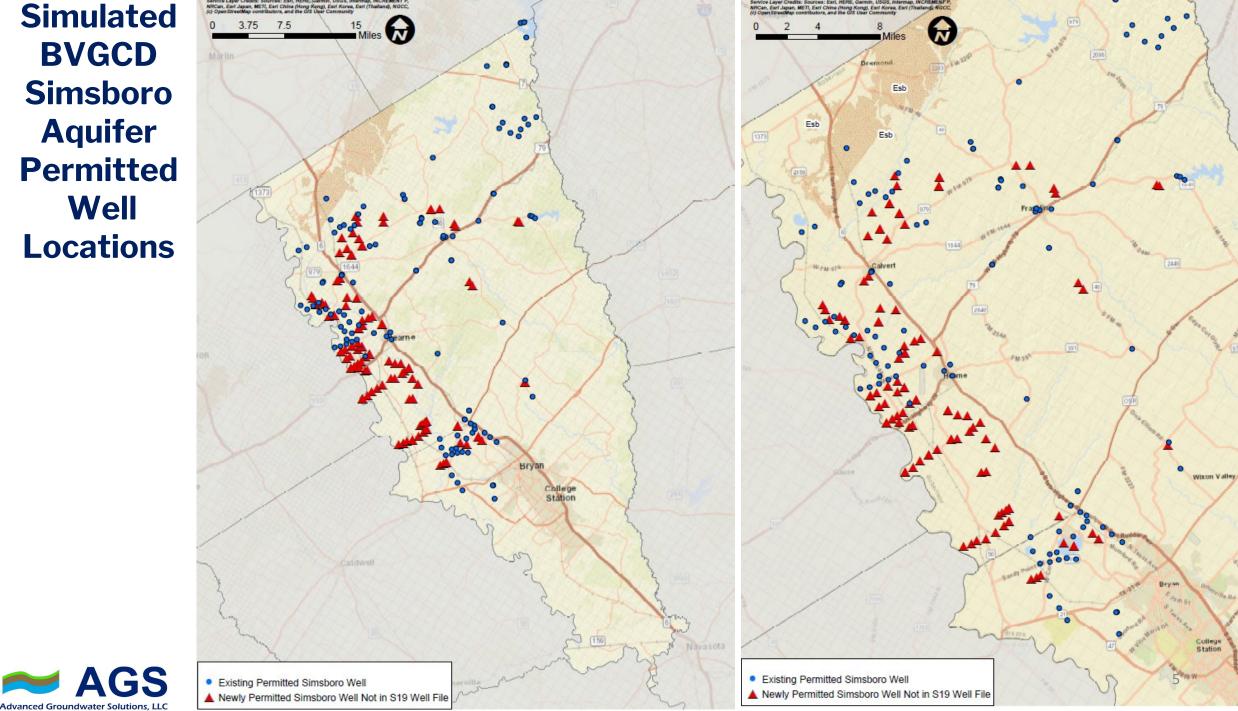
2023 Simsboro Aquifer Permits: 156,510 ac-ft

- Trey Skiles (3,400 ac-ft)
- James Brien (4,115 ac-ft)
- Robertson County WSC (518 ac-ft)
- Wickson Creek SUD Well 9 (1,879 ac-ft)
- City of Calvert (325 ac-ft)
- City of Hearne (325 ac-ft)
- High Timber Resources, L.P. (11,870 ac-ft)
- Badgerjack Resource Holdings, L.P. (16,421 ac-ft)
- Corpora Farms (21,257 ac-ft)

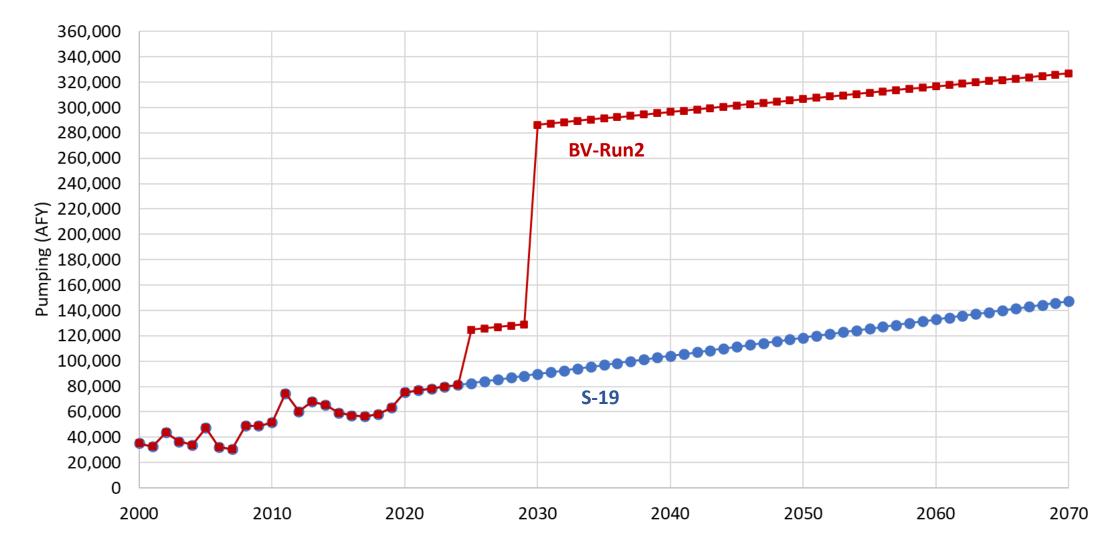


- City of College Station (5,065 ac-ft)
- Burnside Investments, Inc. (9,189 ac-ft)
- Corpora Farms Mumford (1,940 ac-ft)
- Cula d'Brazos LLC (12,000 ac-ft)
- DTB Investments LP (15,227 ac-ft)
- Ely Family Partnership (13,873 ac-ft)
- Fazzino Investments LP (10,348 ac-ft)
- L. Wiese Moore LLC (4,452 ac-ft)
- RH2O LLC (8,130 ac-ft)
- Wellborn SUD (1,972 ac-ft)

Simulated BVGCD Simsboro Aquifer **Permitted** Well Locations

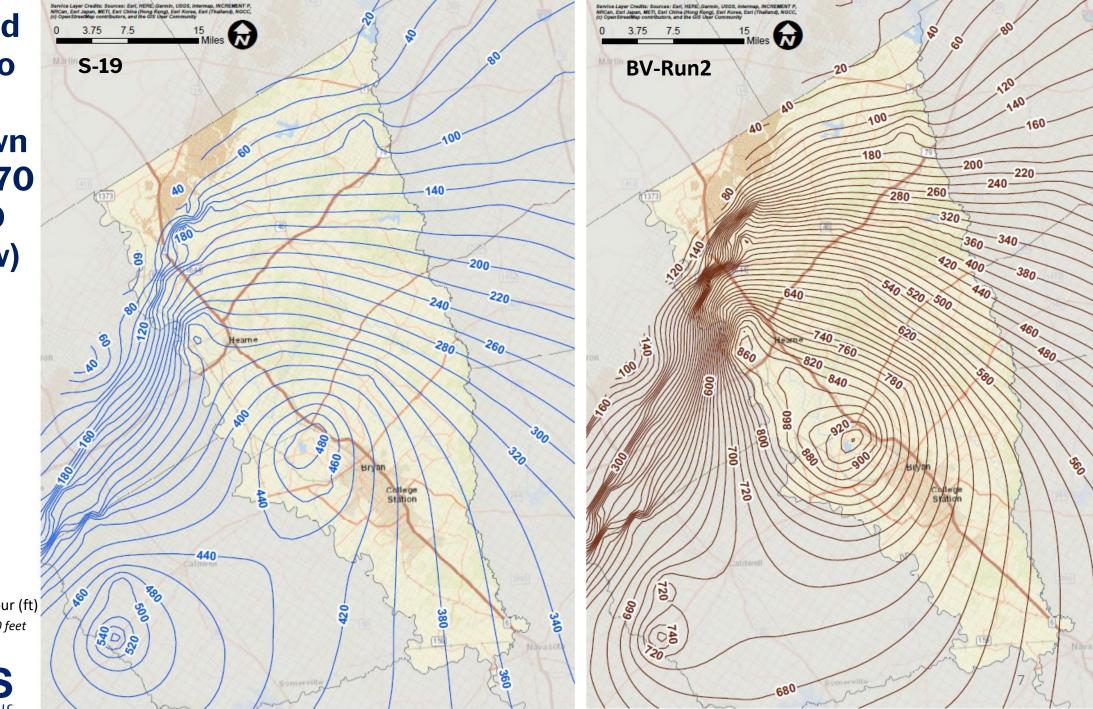


Comparison of Simulated Pumping in Simsboro





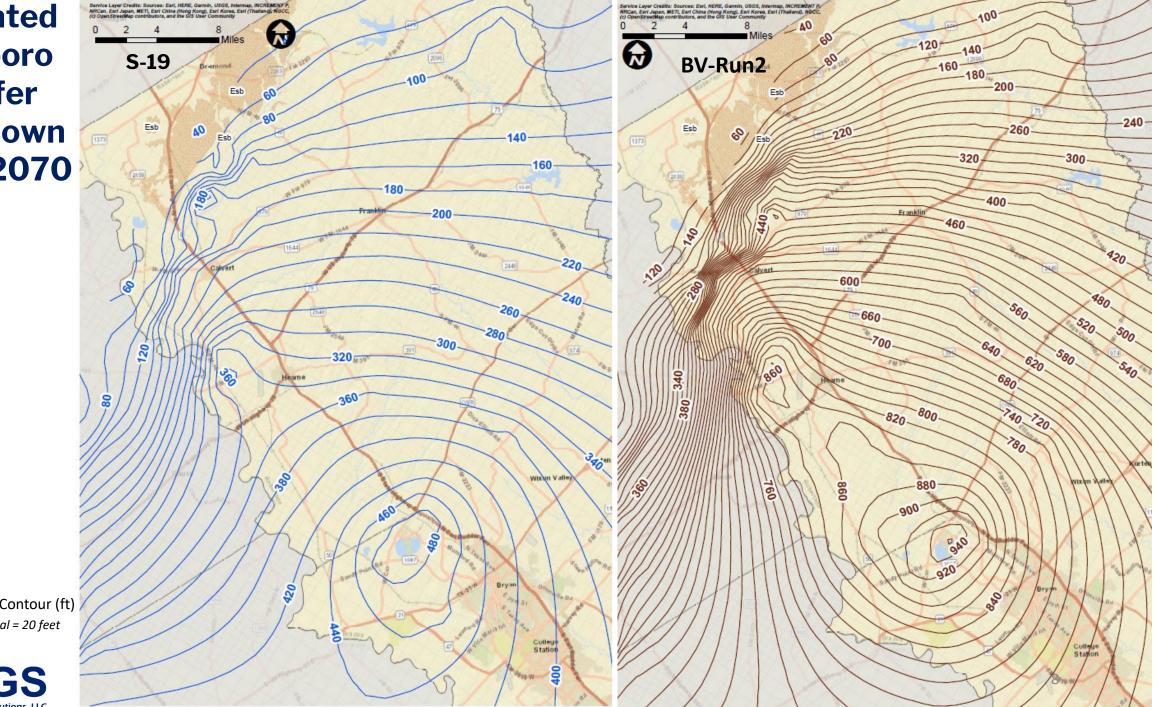
Simulated Simsboro Aquifer Drawdown 2000-2070 (BVGCD Overview)



Drawdown Contour (ft) Contour Interval = 20 feet



Simulated Simsboro Aquifer Drawdown 2000-2070



> Drawdown Contour (ft) Contour Interval = 20 feet

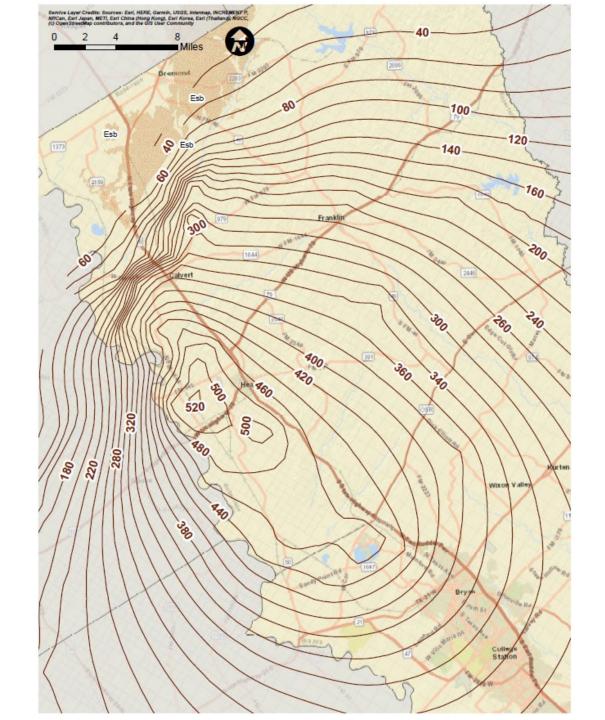


Additional Drawdown In the Simsboro Aquifer **Due to Permitted Pumping** Issued **Following the Development** of the S-19 **Well File**

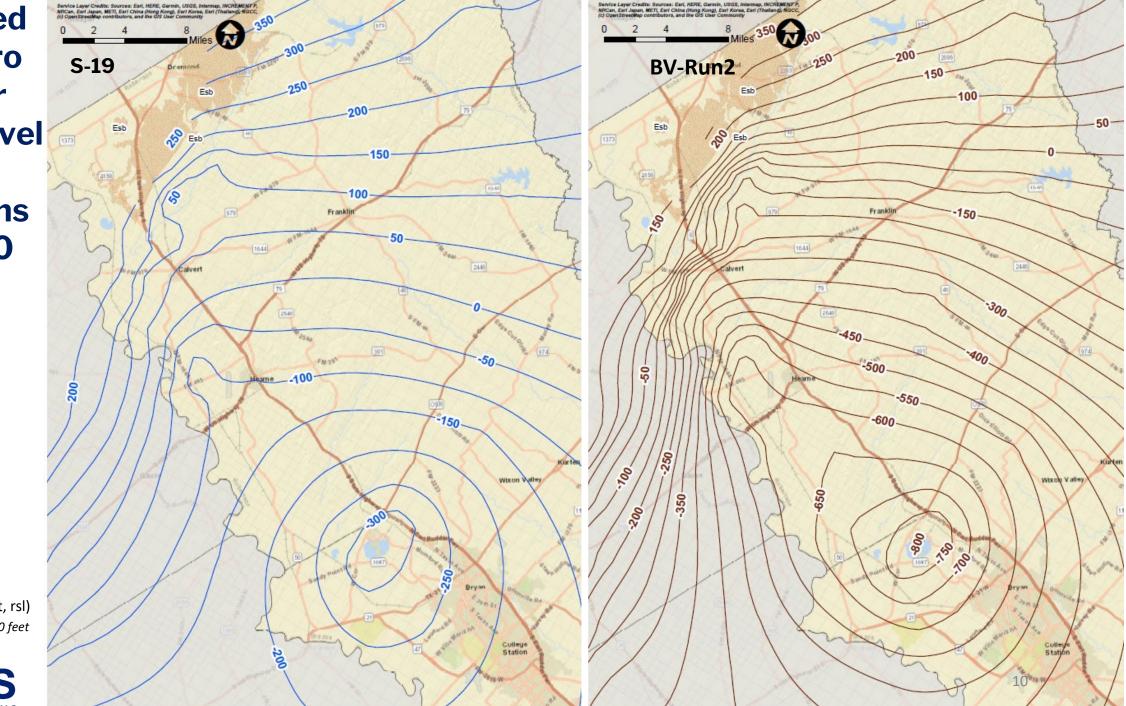
Additional Drawdown = BV-Run2 minus S-19

> Drawdown Difference Contour (ft)
Contour Interval = 20 feet





Simulated Simsboro Aquifer Water Level /Head Elevations at 2070



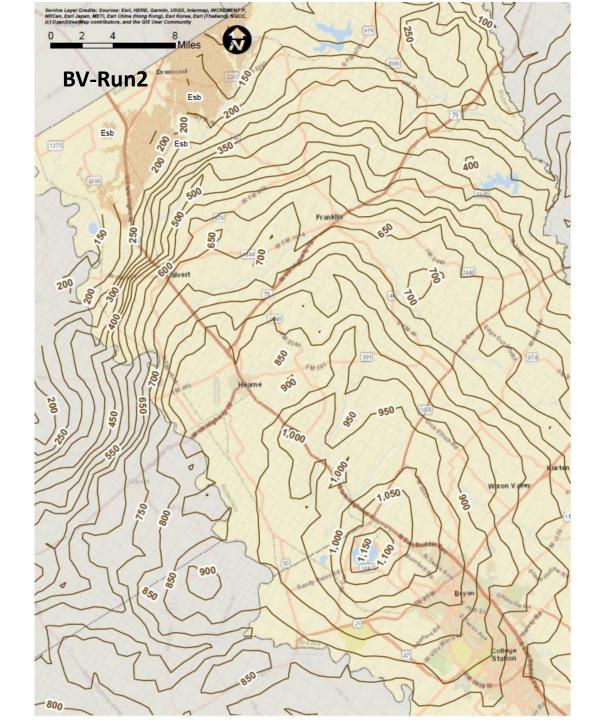
Head Contour (ft, rsl) Contour Interval = 50 feet



Simulated Depth to Water in the Simsboro Aquifer at 2070

Water level Depth Contour (ft, rls)
Contour Interval = 50 feet



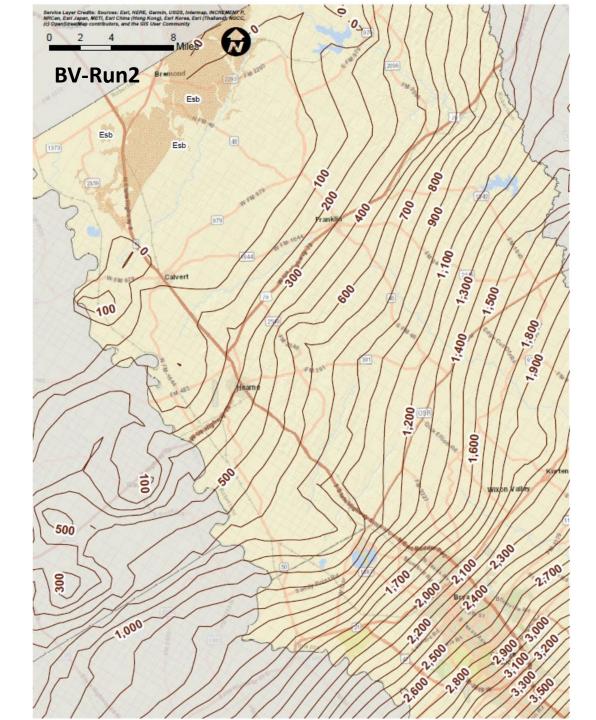


* Slide Updated 03/01/24

Simulated Remaining Available Drawdown above the top of the Simsboro Aquifer at 2070

Available Drawdown Contour (ft) Contour Interval = 100 feet





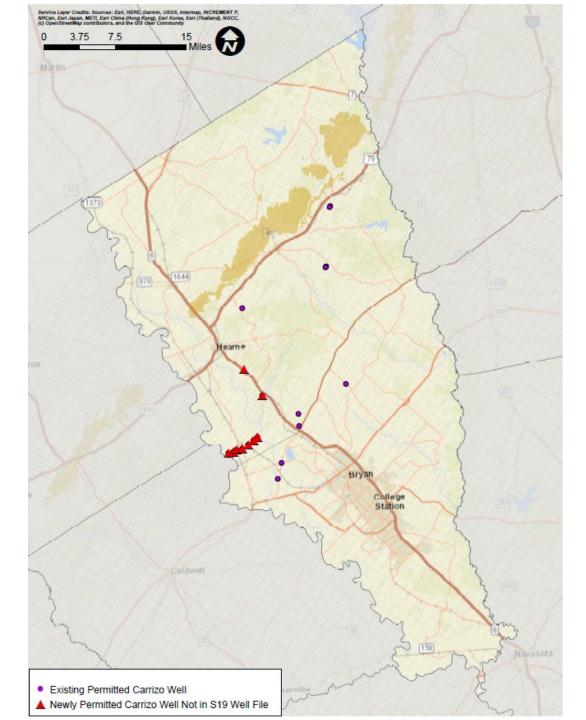
Carrizo Aquifer Assumptions for BV-Run2

2023 Carrizo Aquifer Permits: 7,737 ac-ft

- DTB Investments LP (7,612 ac-ft)
- BBL Operating (25 ac-ft)
- James Johnson (100 ac-ft)

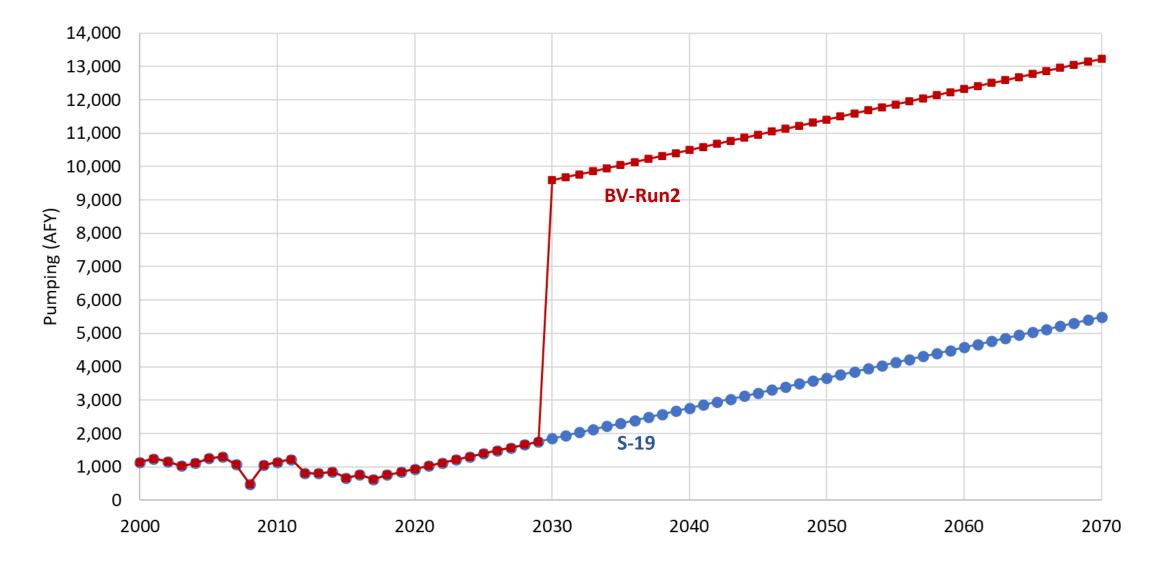


Simulated BVGCD Carrizo Aquifer Permitted Well Locations



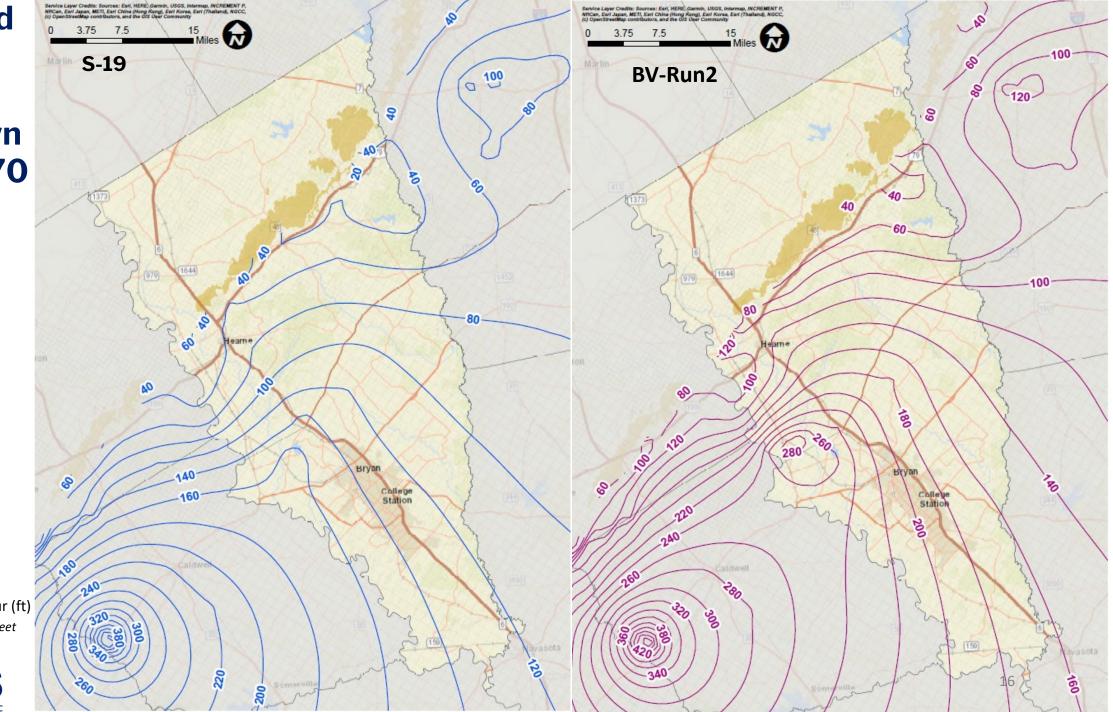


Comparison of Simulated Pumping in Carrizo





Simulated Carrizo Aquifer Drawdown 2000-2070



Drawdown Contour (ft)
Contour Interval = 20 feet

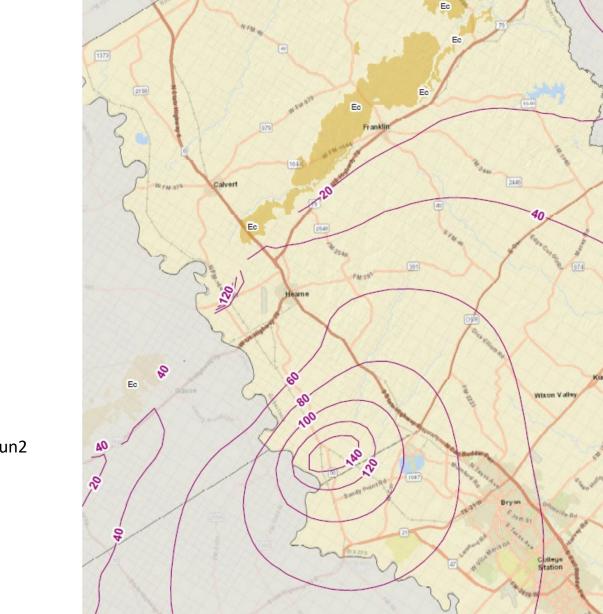


Additional Simulated Drawdown in the Carrizo Aquifer **Due to Permitted Pumping** Issued **Following the Development** of the S-19 **Well File**

Additional Drawdown = S-19 minus BV-Run2

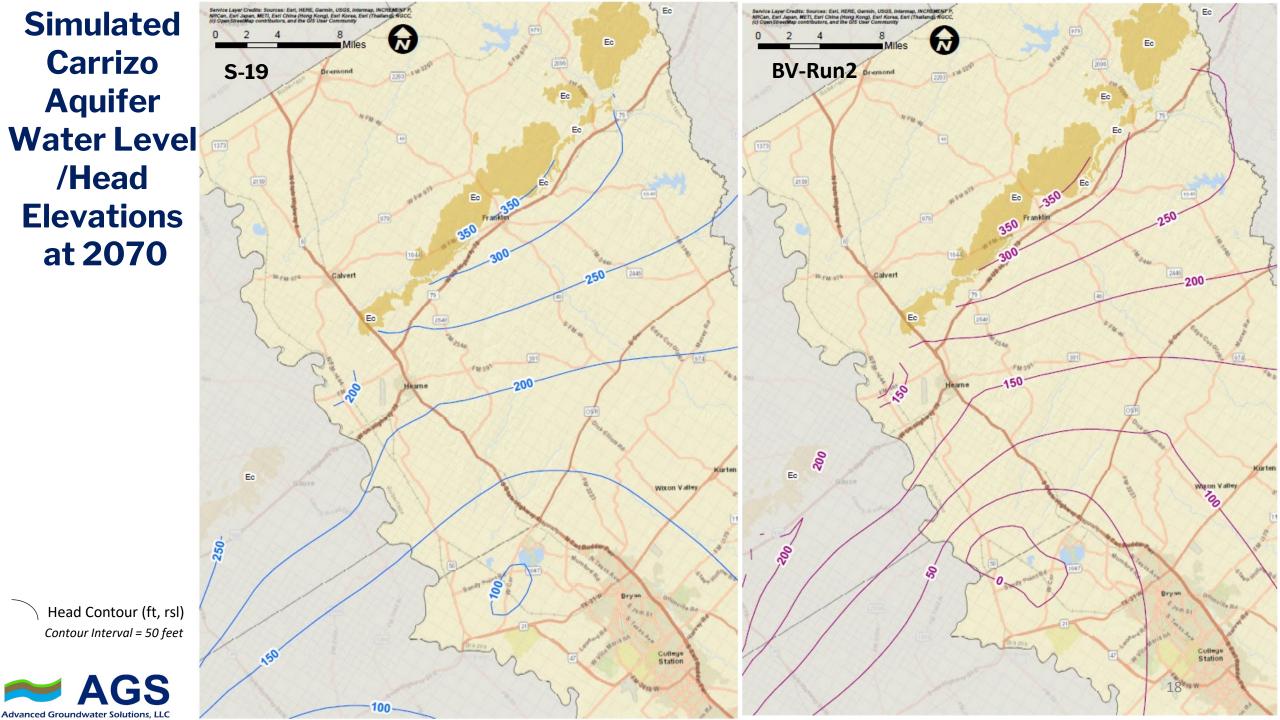
> Drawdown Difference Contour (ft)
Contour Interval = 20 feet

Advanced Groundwater Solutions, LLC



N

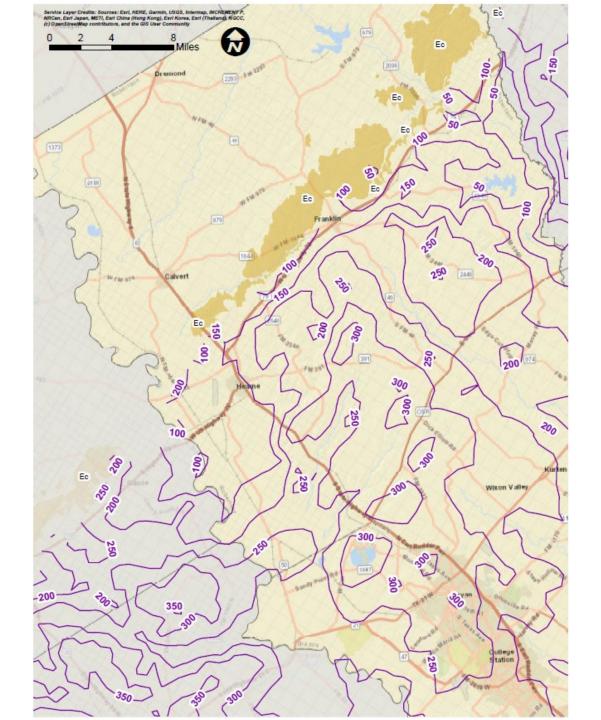
Ec



Simulated Depth to Water in the Carrizo Aquifer at 2070

> Water level Depth Contour (ft, rls) Contour Interval = 50 feet



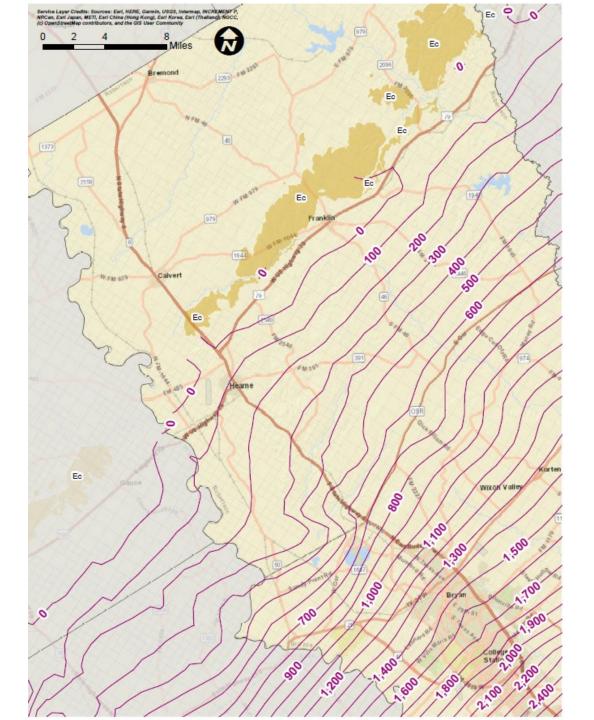


* Slide Updated 03/01/24

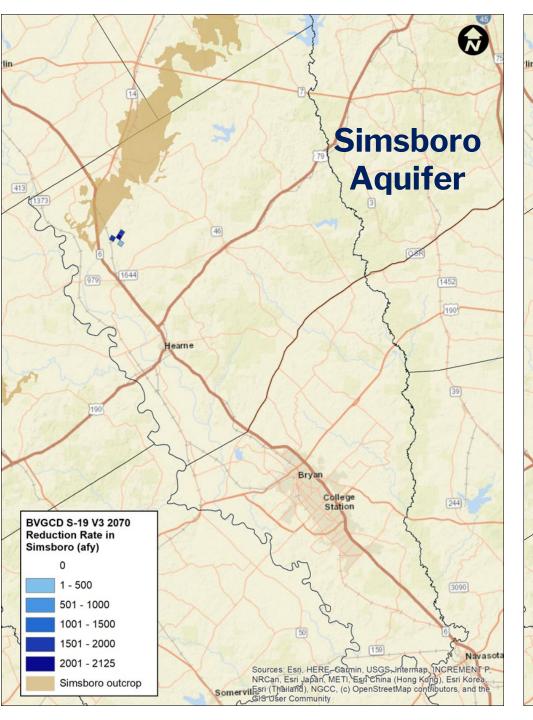
Simulated Remaining Available Drawdown above the top of the Carrizo Aquifer at 2070

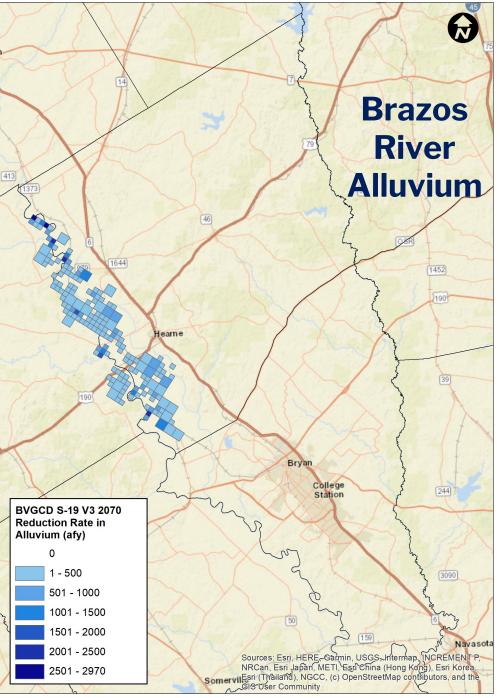
> Available Drawdown Contour (ft) Contour Interval = 100 feet





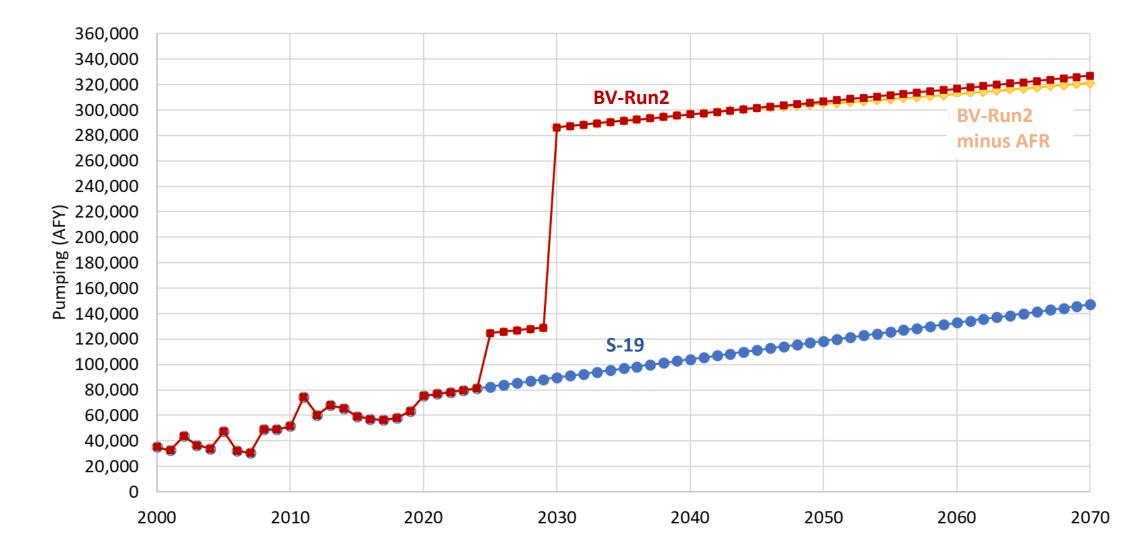
Locations of MODFLOW-USG Auto Flow Reduction (AFR) in the Simsboro Aquifer and Brazos River Alluvium





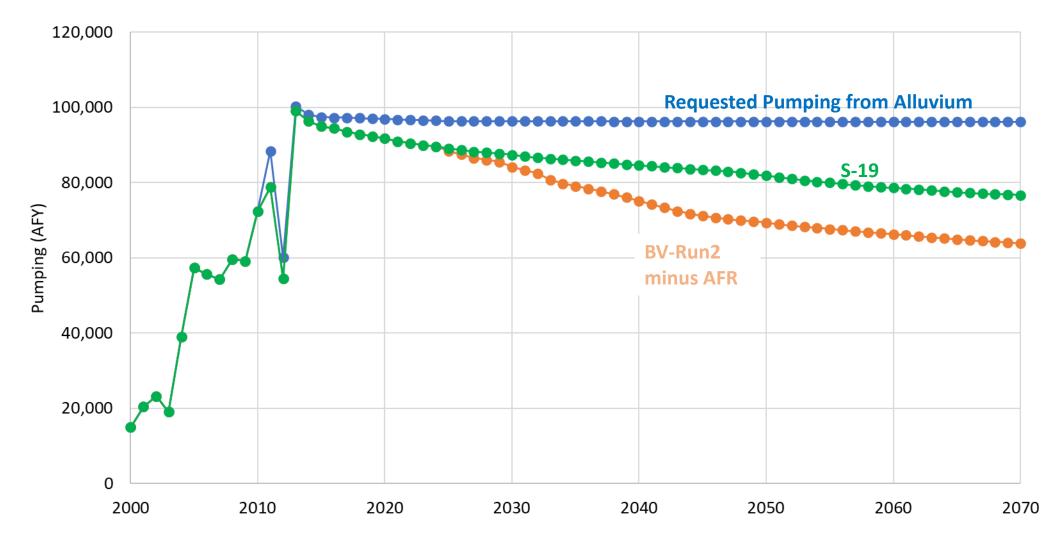
Advanced Groundwater Solutions, LLC

Simulated AFR in Simsboro by MODFLOW-USG





Simulated AFR in Brazos River Alluvium by MODFLOW-USG





Average Simulated BVGCD Drawdown Through Time

