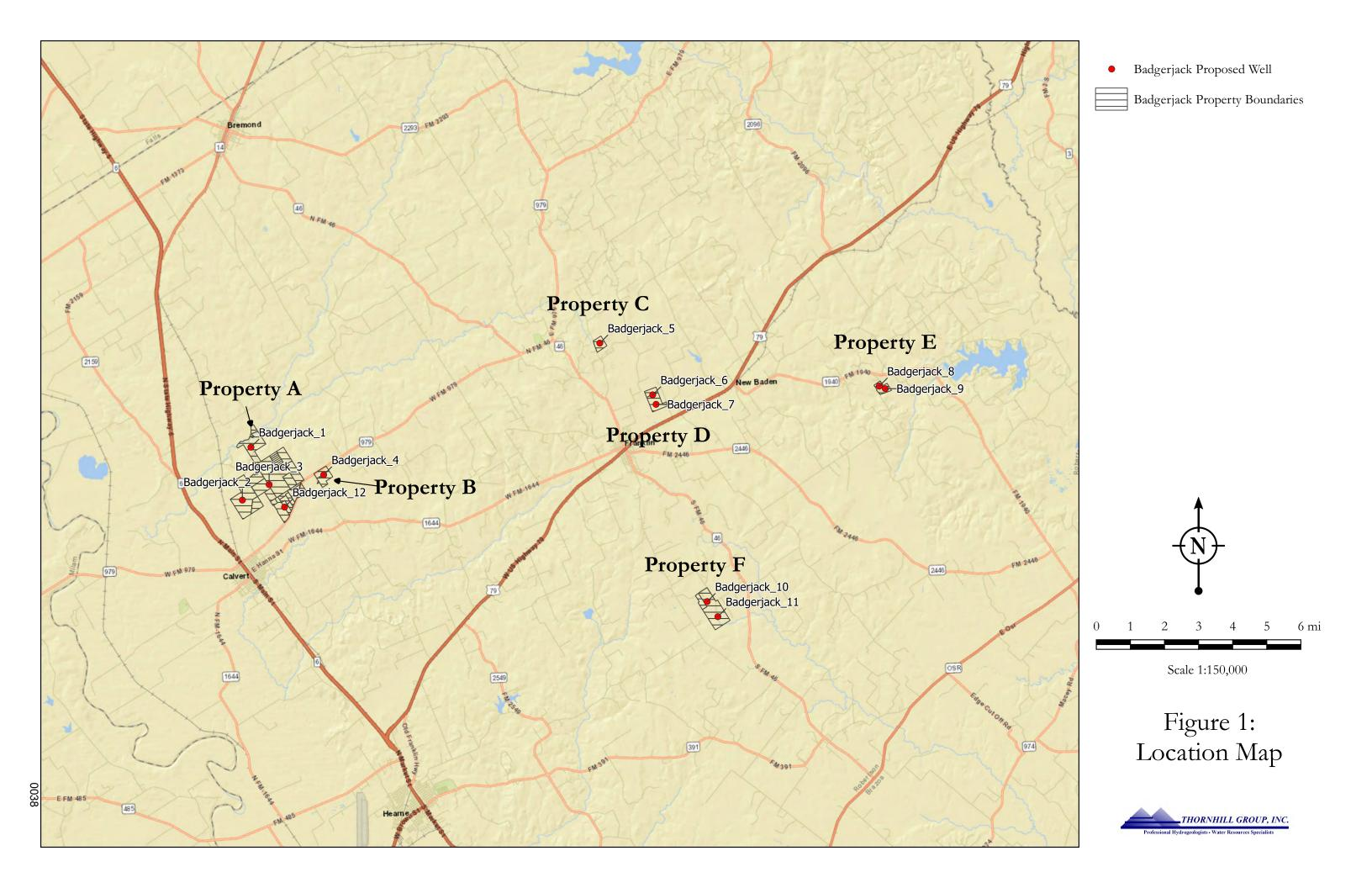
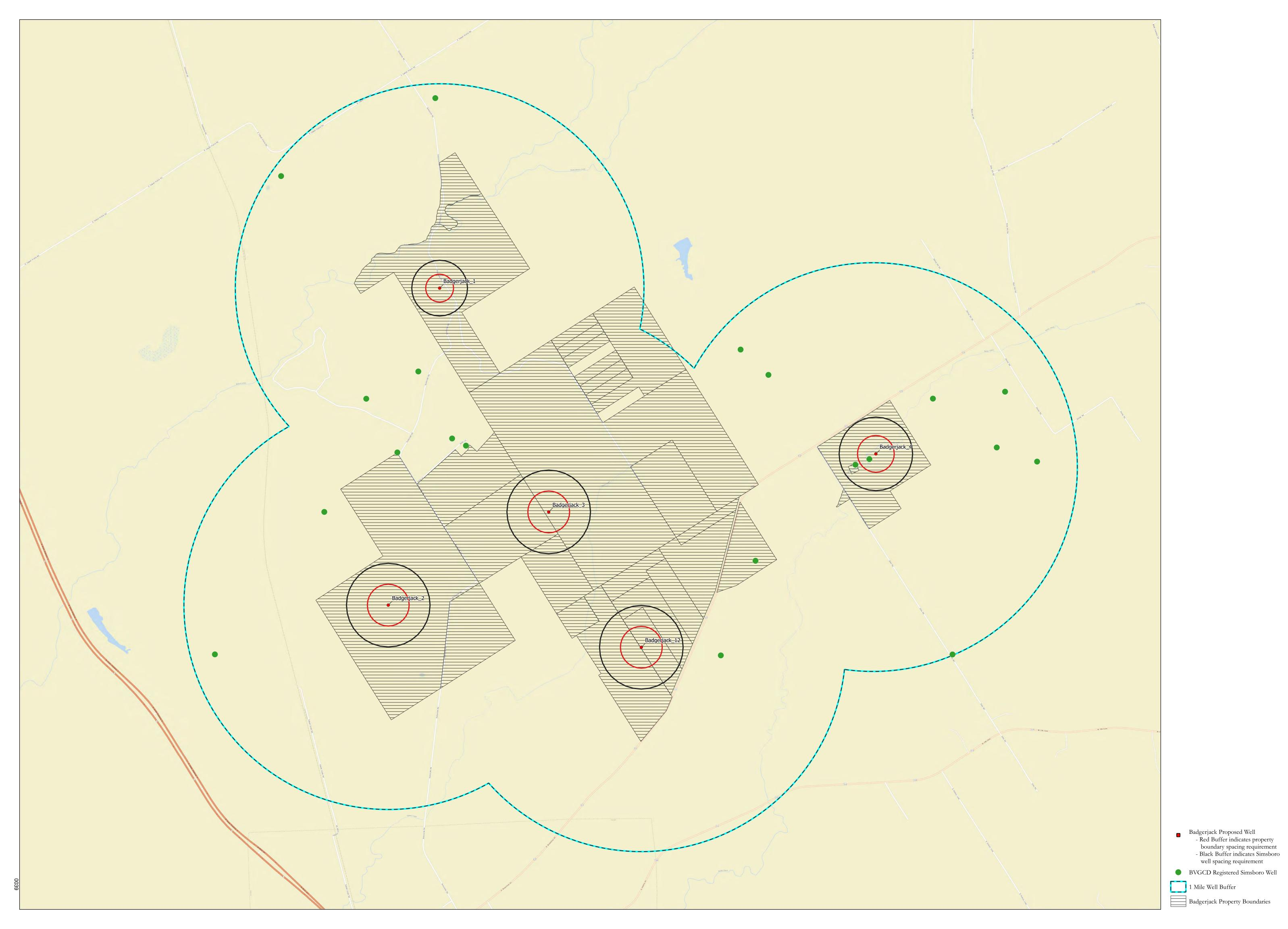
## ATTACHMENT 1 – FIGURES



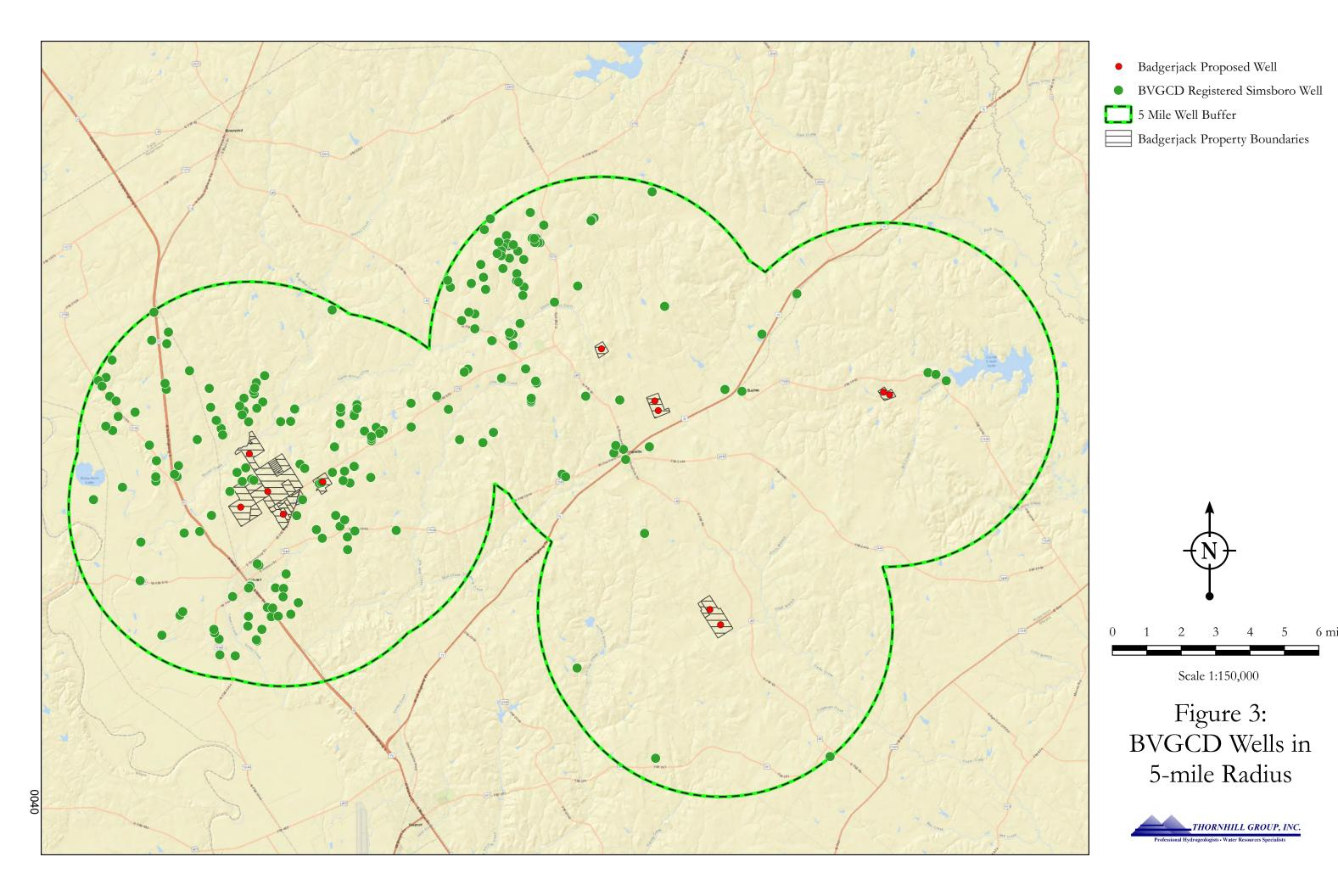


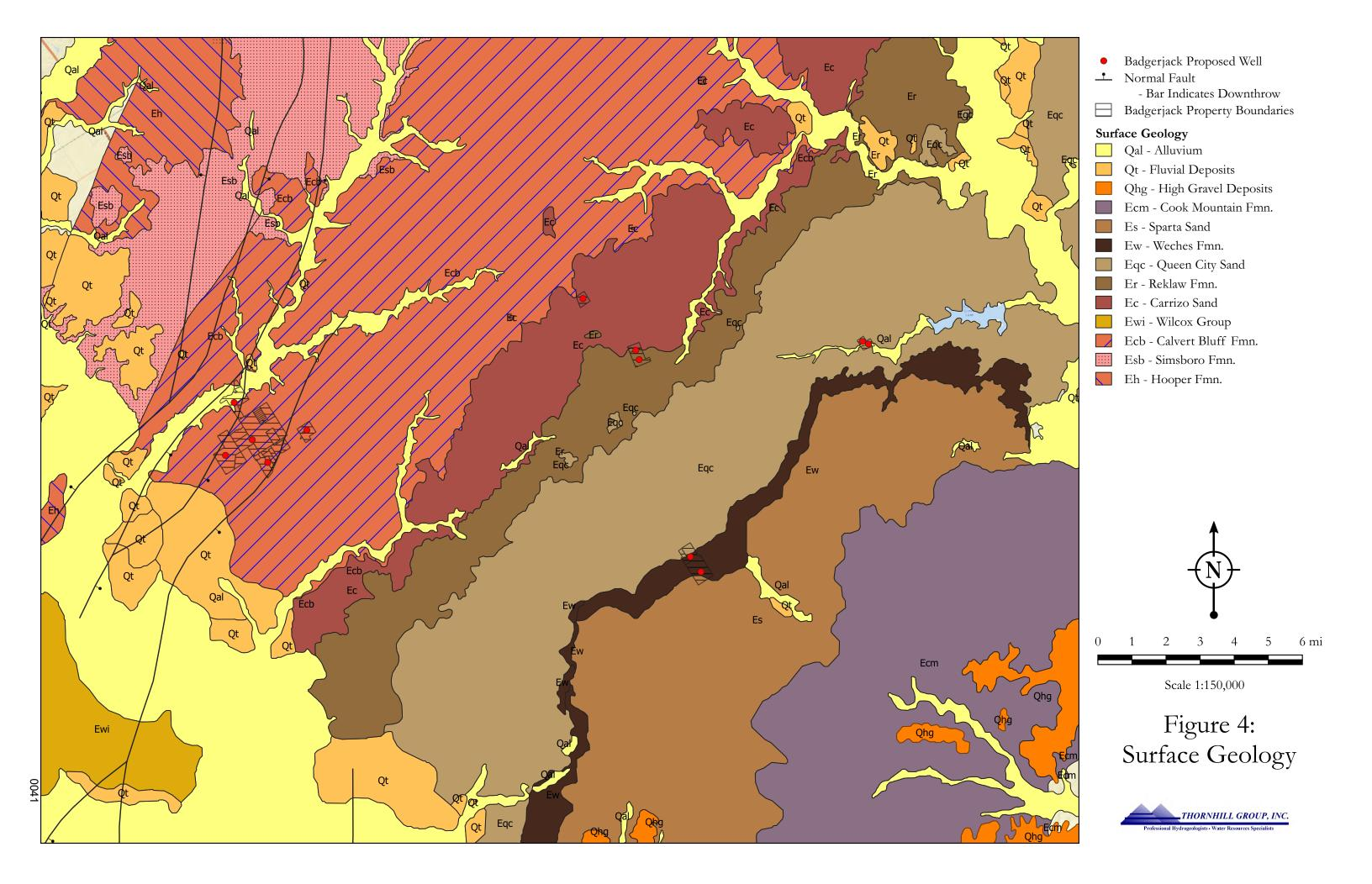
Scale 1:12,000

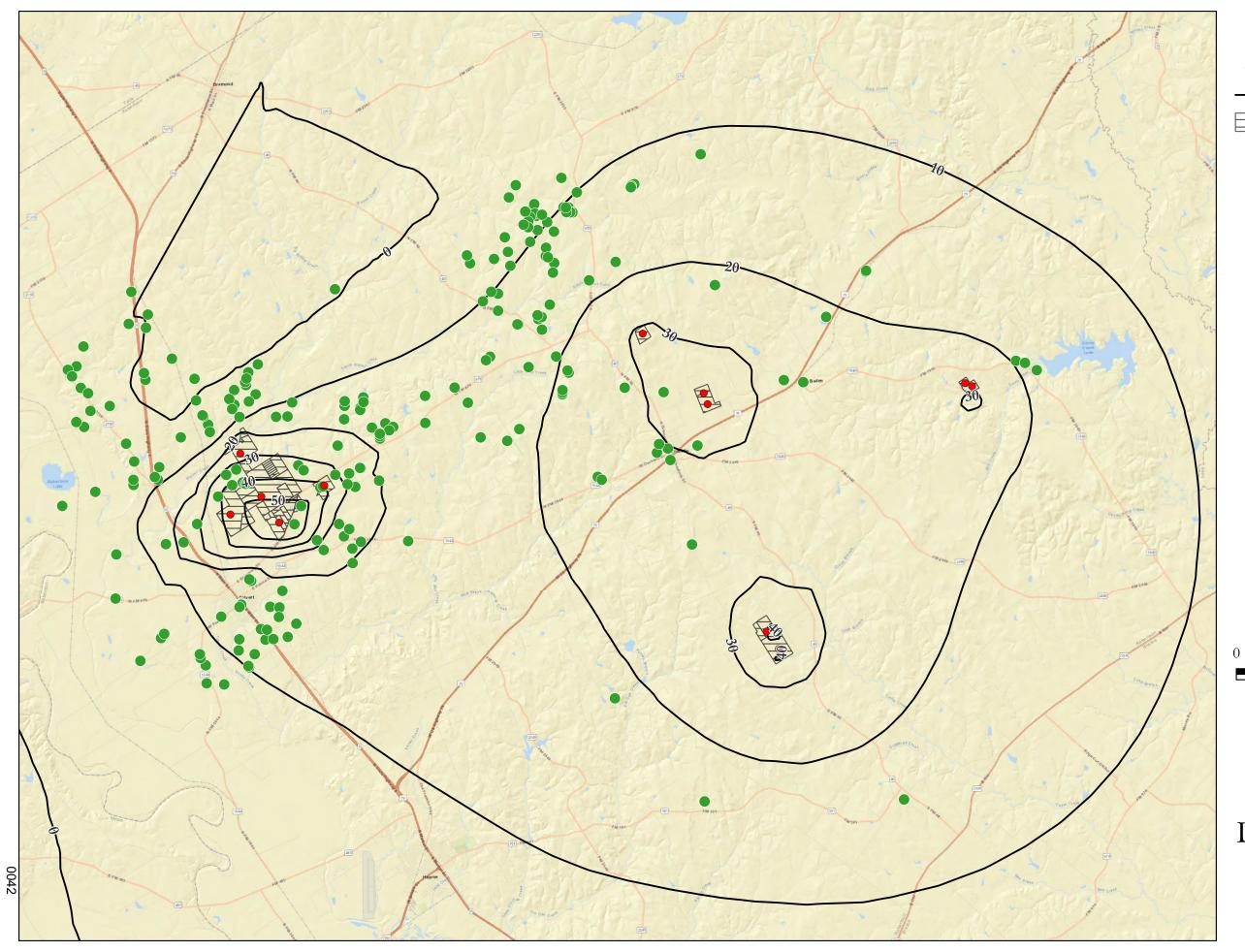
Figure 2: BVGCD Wells

Within 1 Mile

THORNHILL GROUP, INC.
Professional Hydrogeologists • Water Resources Specialists







- Badgerjack Proposed Well
- BVGCD Registered Simsboro Well
- 1-Year Drawdown (feet)
- Badgerjack Property Boundaries

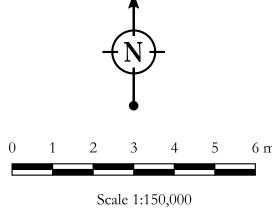
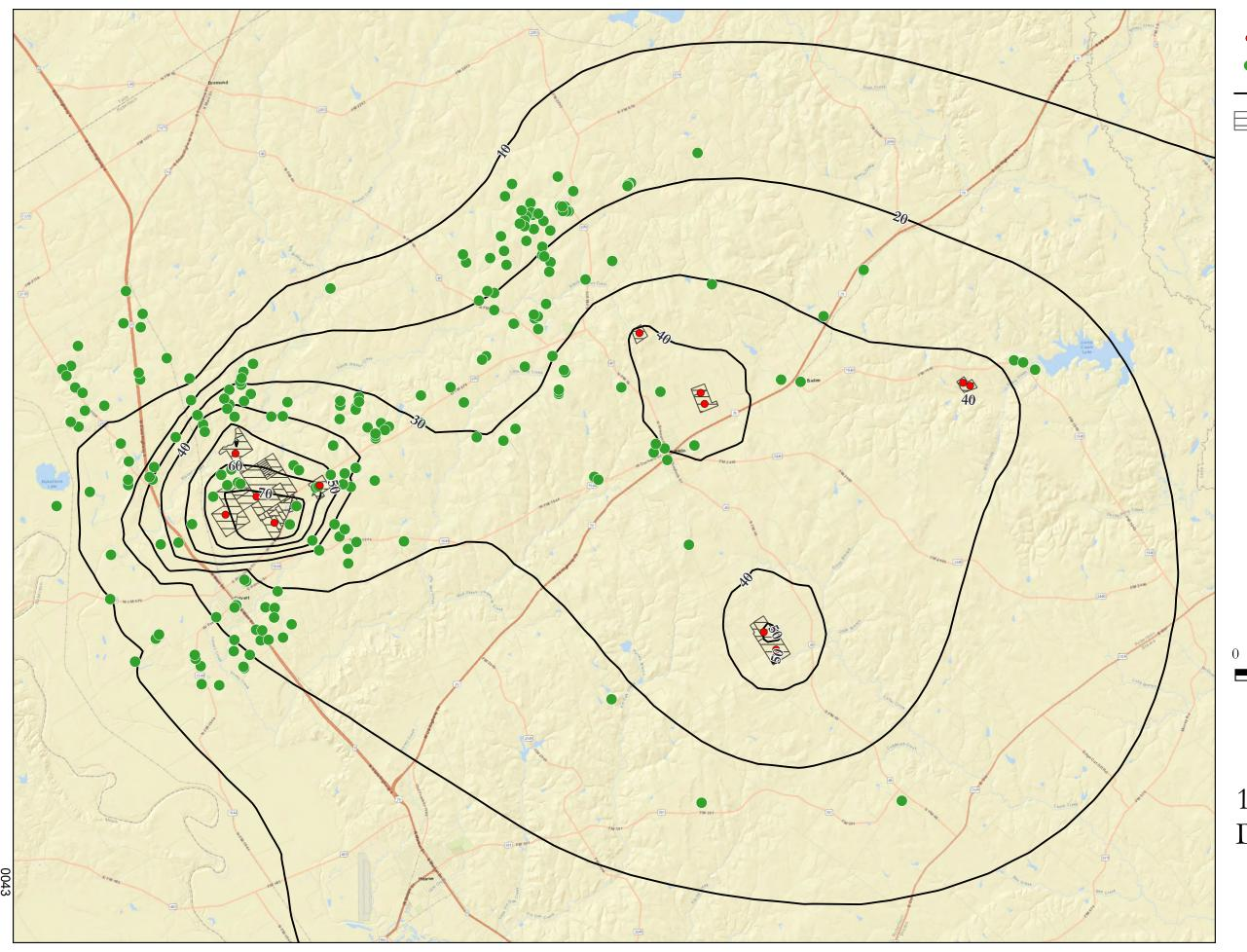


Figure 5: 1-Year QCSP GAM Drawdown Contours





- Badgerjack Proposed Well
- BVGCD Registered Simsboro Well
- ---- 10-Year Drawdown (feet)
- Badgerjack Property Boundaries

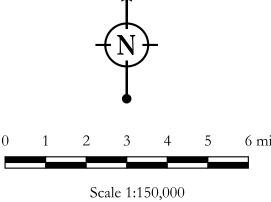
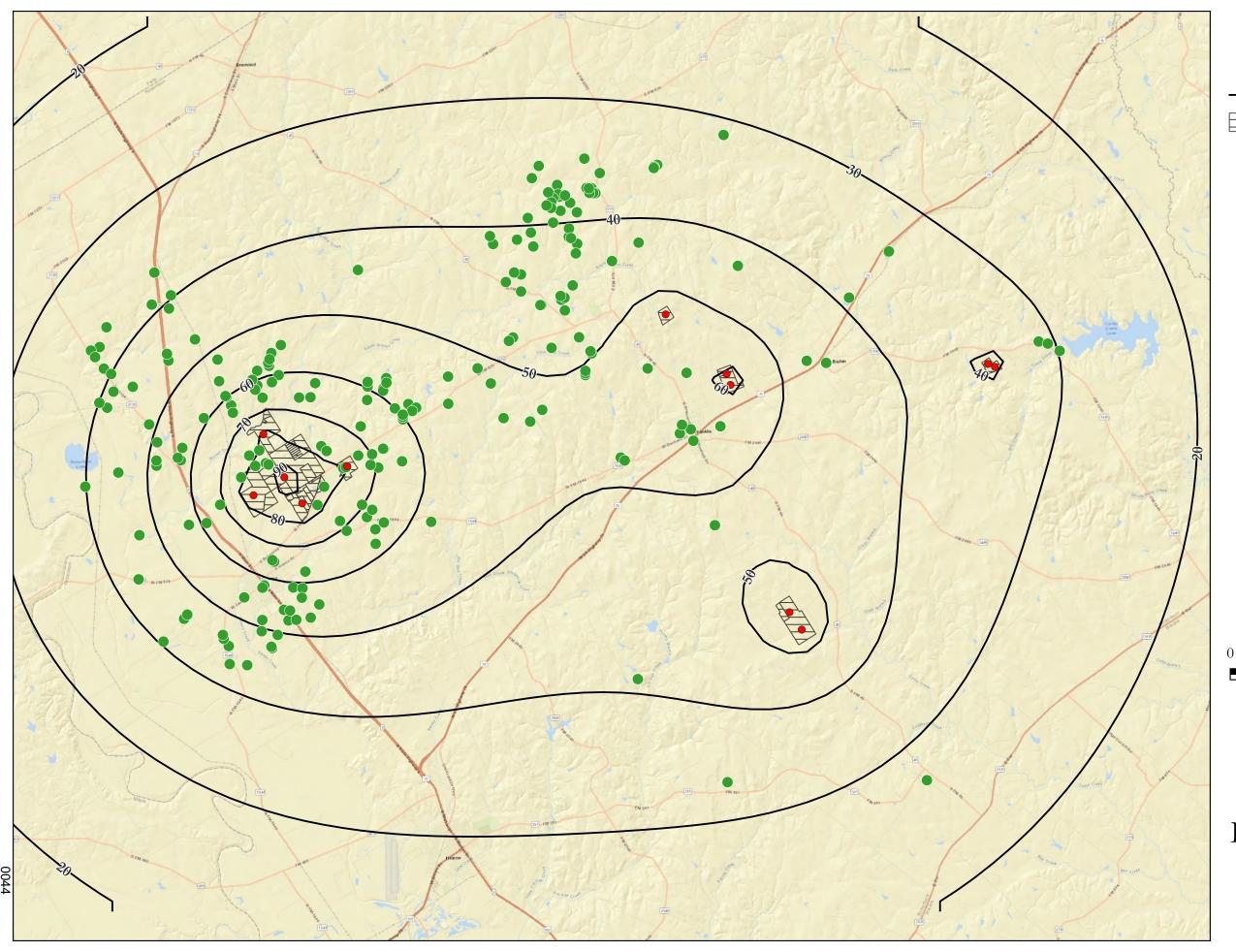


Figure 6: 10-Year QCSP GAM Drawdown Contours





- Badgerjack Proposed Well
- BVGCD Registered Simsboro Well
- 1-Year Drawdown (feet)
- Badgerjack Property Boundaries

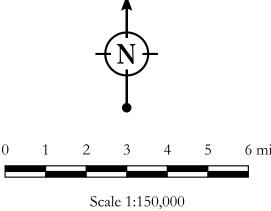
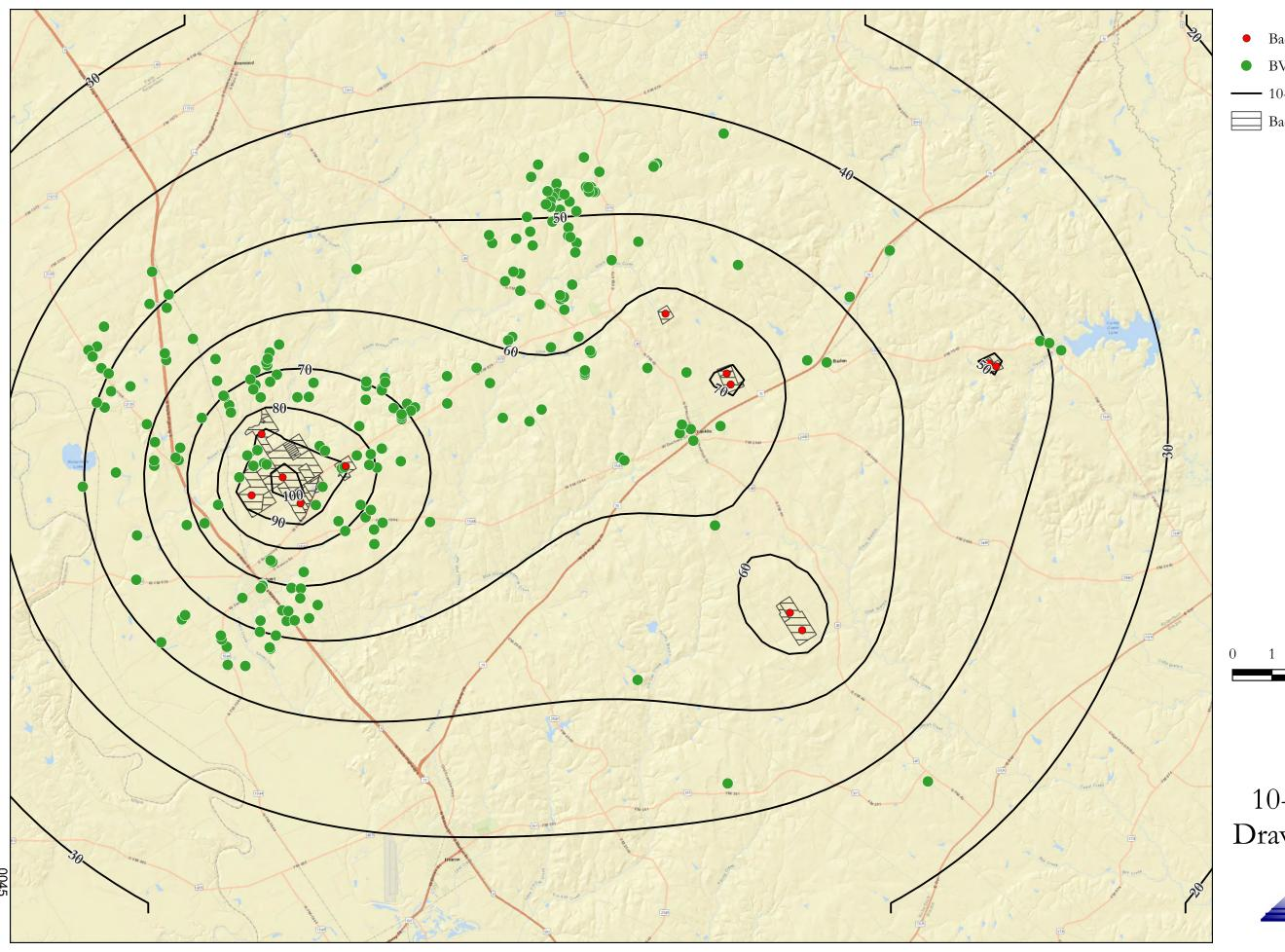


Figure 7: 1-Year Analytical Drawdown Contours





- Badgerjack Proposed Well
- BVGCD Registered Simsboro Well
- ---- 10-Year Drawdown (feet)
- Badgerjack Property Boundaries

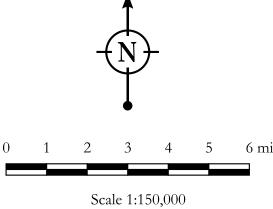


Figure 8: 10-Year Analytical Drawdown Contours

